



REFERENDUM VERSION SEPTEMBER 2022

Foreword

Dear Dartmouth Resident,

The beauty and appeal of our town cannot be taken for granted. Despite the obvious benefits of having a plan agreed by residents that offers a roadmap for our future and carries legal weight, producing a Dartmouth Neighbourhood Plan (DNP) has been a challenging process. Many of the issues we are tackling now have been around and identified for up to 20 years in some cases.

Over this time, there have been several studies to propose solutions to the particular issues facing our lovely town and its infrastructure. Dartmouth Town Council (DTC) agreed to resurrect the DNP in January 2019 and agreed its Terms of Reference. We have been assisted by their positive contribution and their approval of the current plan.

The economic circumstances of Dartmouth residents varies considerably across the Parish. Although large parts of the plan area are the least deprived areas in England, Townstal falls within 30% of the most deprived areas particular with respect to lowest in income, employment and health. There are signs that the deprivation scores for Townstal are rising but they remain a serious concern and the policies of this plan seek to address these inequalities.

Our DNP should be sustainable and deliverable, cater for the needs of current generations and an ageing population but ensure that growth does not mean worse lives for future generations. It seeks to sustain the natural and historic qualities of the Parish and to conserve them for the future enjoyment of all. Our vision, contained within this plan, will help shape the future of the area in which we live and work through to at least 2034.

In drawing up our plan, the policies and the process we have followed respect the Neighbourhood Planning (General) Regulations 2012. I am indebted to all members of the Steering Group and the Topic Groups for their diligence and hard work. We are grateful also for considerable help and input from the community at large and from a wide range of people and local organizations, via public surveys, our website and via consultations. The views and comments received form part of the evidence base that supports and shapes the plan.


The policies of this plan focus on land use matters and views expressed most strongly by the community such as safeguarding our natural environment and setting within the South Devon Area of Outstanding Natural Beauty (AONB), protecting our historic environment, improving our year round economy on a sustainable basis, helping address long standing transport and parking issues, improving our community facilities, providing truly affordable homes for those who need them and addressing the inequalities across our Parish. We recognise the delicate balance that must exist between protecting our heritage and providing for the future needs of a well-rounded community. To this end, we propose a coordinated approach by all key stakeholders in finding workable solutions for the common good, either as policy proposals or as aspirations that need resolution.

We now have a Plan which we believe is worthy of your attention and approval. This Plan has not been imposed on us by any other body. All local residents on the Electoral Roll can elect to decide whether or not to adopt this Neighbourhood Plan through a local referendum. It is submitted on behalf of DTC who have endorsed this version.

We hope you will support us and help to secure a positive, vibrant and healthy future for our lovely town and its residents.

Robert Brooke, Chair Neighbourhood Plan Steering Group (NPSG)





All mapping in this document has been sourced from Parish Online. © Crown copyright and database right all rights reserved 100022628 2020© Contains Ordnance Survey data Crown Copyright and database right 2020



Page Number

Forew	ord	1
Conter	nts	3
List of	Maps	4
1.	Introduction and vision for Dartmouth Parish	5
2.	Key themes, priorities and objectives	9
3.	Why we need a Neighbourhood Plan?	12
4.	How the Plan has been prepared	15
5.	About the town and parish of Dartmouth	20
6.	Proposed policies for the Plan	40
	Green Environment	40
	Economy and Jobs	57
	 Sustainable Transport, Infrastructure and 	
	Connectivity	64
	Town Environment	70
	Housing and Homes	82
	Health and Wellbeing	91
7.	A sustainable and deliverable plan	103
8.	What happens next?	105
9.	List of acronyms and glossary	106
10.	Appendices and supporting evidence	107

Contents



List of Maps

- 1. Neighbourhood Plan Area
- 2. Landscape Character Types
- 3. Extent of South Devon AONB
- 4. Dartmouth Conservation Area
- 5. South Devon Heritage Coast Policy Area
- 6. Undeveloped Coast Policy Area
- 7. The Green Matrix of Dartmouth
- 8. Local Green Spaces
- 9. Locally Important Views
- 10. Flood Risk Areas
- 11. Settlement Boundary
- 12. Primary and Secondary Shopping Areas
- 13. Existing and proposed pedestrian rights of way
- 14. Area safeguarded for Coach Parking
- 15. Non-Designated Heritage Assets
- 16. Civic Spaces
- 17. Former Hospital and Zion Place Health Centre
- 18. Area for Emergency and Community Services
- 19. New slipway in the vicinity of the Higher Ferry
- 20. Dartmouth Academy



1. Introduction and a vision for Dartmouth Parish

1.1 Dartmouth is a beautiful coastal town situated at the mouth of the River Dart. It is rich in heritage, maritime history and much of the parish lies within the South Devon Area of Outstanding Natural Beauty (AONB) – one of Britain's finest protected landscapes loved for its rugged cliffs, estuaries, inspiring coastal foot paths, coves, rolling hills and peaceful countryside. This community has been forged through links to the sea, stretching back to the Middle Ages. The town and parish have evolved, into the 21st Century with the local economy diversifying, most notably, into a major UK tourism destination motivated by the town's heritage, vibrancy, idyllic coastal and river landscape.

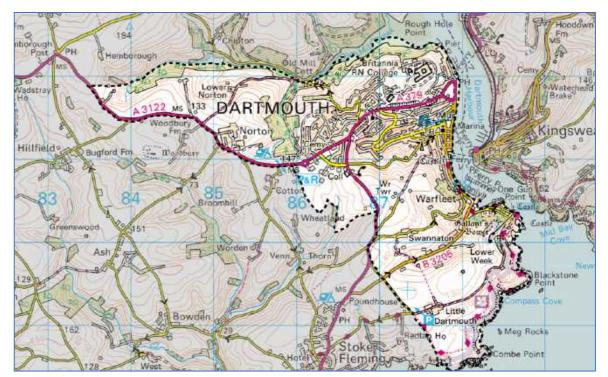
1.2 The economic circumstances of Dartmouth residents vary considerably across the Parish. Although large parts of the plan area are the least deprived areas in England, Townstal falls within 30% of the **most** deprived areas (28% 2019, 24% 2015) and the Indices of Multiple Deprivation (IMD) scores lowest in income deprivation (19%) employment (15%) and health (19%). There are signs that the level of deprivation in Townstal is reducing but it remains a concern and the policies of this plan seek to address these inequalities.

1.3 The experience from the Covid Pandemic has exposed the town's dependence on tourism as an economic driver, the shortage of affordable housing, notably for key workers and the need to be more economically sustainable long term, attracting and retaining more types of businesses and creating a more diverse economic structure.

1.4 This Plan has been prepared and led by Dartmouth residents. Feedback from local residents, landowners, statutory consultees has been sought and acted upon in the final version. The whole parish of Dartmouth was formally designated as a Neighbourhood Plan Area through an application made on 5th September 2014 under the Neighbourhood Planning Regulations 2012 (Part 2) and approved by South Hams District Council (SHDC) on 11th December 2014.



1.5 The area covered by the Plan is Dartmouth parish and illustrated in Map1. The Plan will run until 2034, in parallel with the adopted Plymouth and South West Devon Joint Local Plan (JLP) or the Development Plan. Once adopted the Plan will join the JLP as part of the Development Plan



Map 1 Dartmouth Neighbourhood Plan Area

1.6 A considerable body of evidence has been sourced and collated during the production of the Plan. The background data on which the Plan is based is included in the Appendices.

1.7 This document is the Referendum version of the Plan. The earlier version was sent to an independent Examiner to review, it was considered sound subject to amendments and can now go to a referendum. Those living within the designated Parish of Dartmouth and on the electoral role now get the opportunity to vote for whether or not the Plan should be adopted. If successful at the local referendum the Plan will then form part of the Development Plan of the South Hams alongside the Joint Local Plan. This statutory status as part of the Development Plan gives a Neighbourhood Development Plan far more weight than some other community planning documents, such as parish plans, community plans and village design statements. As a formal planning document, it can be used in determining planning applications.

1.8 A Formal 'Consultation Statement' and 'Basic Conditions Statement' was submitted to SHDC and thence to the Examiner alongside this Plan.

1.9 SHDC also carried out a Strategic Environmental Assessment (SEA) and Habitat Regulations Assessment (HRA) screening on the Plan.



1.10 A Vision for Dartmouth

1.10.1 During the Neighbourhood Planning Process the Steering Group drafted a vision for the Parish and Plan; this was posted on the Plan website and refined through a facilitated event. The following version was subsequently adopted.

Dartmouth towards 2034 – Planning our future

With its exceptional setting between dramatic coastline and countryside in an area of outstanding natural beauty, it is no surprise that historic Dartmouth with its naval traditions is so loved by residents and visitors alike. The future success of our town depends on an understanding of the delicate balance between many competing factors. We identify these factors, and endeavour to sustain and nourish those elements that will enable Dartmouth to thrive for future generations.

The beauty and appeal of our town cannot be taken for granted. With only limited space available, increasing demands for development must be balanced by the need to enhance our environment and protect our heritage. We wish to conserve our matrix of green spaces, vital for the wellbeing of wildlife and people, young and old alike. A healthy community is a cohesive one. We identify opportunities for housing, employment and recreation. These, combined with more efficient and sustainable transport, good communications, excellent schools, and health and social facilities that cater for all needs, will help all members of our community. And we will encourage biodiversity and effective protection against coastal erosion and flooding from climate change. New technological advancements will offer new and exciting opportunities to improve our lives; we intend to embrace them.

Careful planning, done for the benefit of all, will enhance our town so that our healthy and vibrant community can continue to grow and flourish.



1.11 Assumptions and constraints

In developing this vision, some working assumptions must be stated.

- The historic town centre by the river is spatially constrained. Identifying suitable and deliverable areas for future development is part of the Neighbourhood Planning process.
- A majority of the DNP is contained within the South Devon AONB. All development must also be aligned to AONB policies for conserving and enhancing this exceptional landscape.
- The Dartmouth Conservation area, Heritage Coast and Undeveloped Coast should be significant considerations in the Plan.
- Any actions to develop the town's built environment or manage the surrounding natural environment must meet the criteria of sustainability and protection of biodiversity.
- The town's resilience in the face of rising sea levels and the increased frequency of severe weather events must be addressed in the period covered by the DNP.

1.12 A key part of the plan process was to set up topic groups reporting to the Steering Group to address the interrelated social, economic and environmental issues to be covered by the plan;

- Our Economy
- Infrastructure
- Our Green Environment
- The Town Environment

Each topic group's work focused primarily on the use and development of land and the associated planning issues. The inter-relatedness of the topics made liaison between the topic groups essential. The work of the topic groups is summarised in topic papers that have informed the Plan and policies and included in Appendix B.

1.13 The Plan has been developed following extensive engagement with the community. Since 2015 the engagement process has identified issues, policy options and sought feedback on the emerging plan. Activities have included:

- Public exhibitions and drop-in events
- Press coverage
- A dedicated website
- Face-to-face sessions with local organisations
- Questionnaires and community surveys distributed to all households and students
- Coordination and update meetings with the Town Council



2.0 Key themes, priorities and objectives

2.1 In this section we describe the themes that underpin the vision and policies of the plan. These have been taken directly from the responses to community surveys and developed by the steering group and its topic groups in consultation with the Town Council.

2.2 To summarise the issues facing the parish the following Strengths, Weaknesses, Opportunities and Threats (SWOT) assessment was developed at a workshop with the Steering Group and was regularly reviewed and updated through the production of the plan.

Strengths	Weaknesses
 63% Parish within the AONB Coastal location Estuary Surrounding countryside and natural environment Locally distinctive and iconic views Historic environment with many heritage assets Distinctive urban and natural character Locally distinctive vernacular architecture Marine/naval heritage Network of green spaces Full statutory 3-16 yr. schooling provision in Parish Active community all year round High level of community led activities Diverse cultural activity with many participants Many festivals (food, music, heritage, culture) Established and loyal tourism industry Active sports clubs High number of independent traders Town has one principal centre although this is changing The presence of the Naval College(BRNC) in the town 	 Ageing population 37% outside the AONB, (leaving it vulnerable to more change) Shortage of affordable housing Holiday short term letting undermines long term rental market and community life No coordinated development /growth strategy Poor traffic environment Lack of economic/employment opportunities No sixth form in the Parish Lack of a clear settlement/ growth strategy Poor connectivity with district and region, especially out of hours 'End of the line' Lack of investment in infrastructure No clear car parking strategy Reliance on seasonal working Low level of good year round employment Footpath network in poor condition Public realm requires improvement Lack of bus shelters Inappropriate design High levels of light pollution Planning and AONB policy not enforced
 Opportunities Affordable Housing Encourage more permanent residents More local employment , business and job opportunities Controls on second homes Protect green spaces and link together Improve biodiversity Adapt to and mitigate against climate change Community (not developer) led change Improve cohesion across the community Making better use of brownfield land Improve appearance and quality of industrial estates Improve transport infrastructure Support for marine businesses and activity Infrastructure and services for changes in work patterns and home working Remove barriers to business Strengthen design quality Reinforce the AONB design guidance Better use of materials More holistic 'blue skies' approach Accelerate improvements and change 	 Threats Loss of Green Infrastructure Loss of the Naval College Loss of primary and a secondary education Flooding Development and developer led change No space and opportunities for long term attractive employment Insufficient affordable housing Insufficient training and career opportunities for young people Lack of support from key stakeholders to future change Poor fit between national legislation and the town (e.g. Permitted Development not always appropriate) National economic challenges impacting long term on the town.

All mapping in this document has been sourced from Parish Online. © Crown copyright and database right all rights reserved 100022628 2020© Contains Ordnance Survey data Crown Copyright and database right 2020



2.3 Themes and Objectives

The themes and objectives tabled below are derived from the community consultation responses and developed by the topic groups and steering group. The objectives listed directly relate to the policies of the plan.

Theme	Objective
Green Environment	 Achieve adaption and mitigation against climate change and carbon reduction Protection of a matrix of green spaces, trees and links, through hedgerows, historic walls, green lanes and paths Protect and expand the network of walks and cycleways Safeguard water quality and the blue (water) environment Prevention of upstream and downstream flooding and soil erosion Protect and enhance the AONB and mitigate against inappropriate development Safeguarding and enhancing biodiversity and the importance of Green Infrastructure and a green matrix. Designation of Local Green Spaces Maintain and enhance the landscape character, condition and quality of the river/estuary Protect Locally Important views
Economy, Jobs and training	 Support sustainable employment growth commercially and individually Enable upgrading and intensification of existing employment uses Support and safeguard tourism related activity and infrastructure Support new emerging start-up businesses Support a green economy Safeguard and enhance the town centre and local centre(s) for retail, tourism, hospitality and service sectors Safeguard space for education and training Support training and apprenticeships and links to FE and HE
Infrastructure	 Prevention of downstream flooding within the town through Green Infrastructure improvements Review private car usage Improved public transport infrastructure Plan car and cycle charging hubs Control of goods and delivery traffic with an out of town hub New ferry (to Noss) Support a Transport Study and emerging transport strategy including the preparation of a robust car parking strategy Improve internet and broadband communications Retention and improvement of public services e.g., toilets



Built and Town	Designate a Settlement Boundary	
Environment	 Design quality and controlling inappropriate development Protection and sympathetic enhancement of historic buildings and their setting Design in sympathy with the historic environment, identifying and celebrating positive precedents including materials and styles Prevent inappropriate subdivision of existing urban plots and gardens Safeguarding heritage assets and listing local assets Protection, expansion and enhancement of civic spaces, townscape and the conservation area Prioritising Brownfield development first Promote more employment land 	
Housing and homes	 Less priority given to market housing Prioritising affordable housing for local people and ways to deliver this (e.g. exception sites) Principal residence requirement controlling second homes Additional homes for older people 	
Health and Wellbeing	 Potential to expand health facilities as population expands Easy access to health facilities for the whole parish Re-use of former NHS sites to include community uses Safeguarding and improving community facilities Improved social care facilities Improved open space for active recreation Improved access to the water for recreation 	



3.0 Why we need a Neighbourhood Plan?

What is a Neighbourhood Plan?

A Neighbourhood Plan (officially called a Neighbourhood Development Plan) is a way of helping local communities like Dartmouth guide and influence the future development and growth of the area in which they live and work. Generally, proposals require the support of the owners of land affected.

3.1 A Neighbourhood Development Plan can....

- Develop a shared vision for our neighbourhood;
- Choose where new homes, shops, businesses and other development should be built;
- Identify and protect important local green spaces;
- Influence what new buildings should look like;
- Promote more development than is set out in the Joint Local Plan (or Development Plan);
- Enhance the historic environment with heritage assets not previously recorded through their listing as Non-Designated Heritage Assets.

3.2 A Neighbourhood Development Plan cannot...

- Conflict with the strategic policies in the Joint Local Plan prepared by SHDC;
- Be used to prevent development that is included in the Joint Local Plan;
- Be prepared by a body other than a parish or town council or a neighbourhood forum.

Planning Context

3.3 Neighbourhood Plans are required to be in general conformity with the National Planning Policy Framework (NPPF) 2021 and the strategic policies of the Local Plan. The planning policies for the South Hams District are set out in the Joint Local Plan (JLP) for Plymouth and South West Devon. The JLP was adopted in March 2019.

3.4 The relevant sections of the adopted Supplementary Planning Document (SPD) to the JLP July 2020 are respected in the Plan. In addition the following previously adopted Development Plan which although they no longer have a planning status helped to inform this Plan;-

- South Hams Local Development Framework Core Strategy (2006)
- South Hams Rural Areas Site Allocations Development Plan Document (DPD) 2011
- 'Saved' policies from the South Hams Local Plan (1996)

3.5 The Neighbourhood Plan must also be in conformity with EU legislation extending beyond the 2020 transition period until such time as new legislation is introduced to withdraw or amend such legislation by the UK Government. Neighbourhood Planning supporters Locality advise that the EU requirements for strategic environmental assessment and habitat regulations (SEA and HRA) will continue to apply in the interim.



3.6 The Countryside and Rights of Way Act 2000 makes specific reference (s85) that Town and Parish Councils as public bodies must have regard to the statutory purpose of an AONB to conserve and enhance natural beauty. This obligation can be reinforced through their Neighbourhood Plans. The NPPF provides specific guidance for those preparing Neighbourhood Plans that include AONBs. This includes;-

- the presence of AONBs can restrict development in order to help achieve sustainable development;
- 'great weight' should be given to conserving and enhancing their landscape, natural and scenic beauty;
- AONBs have the highest status of protection in relation to landscape and scenic beauty, equal to National Parks;
- the conservation of wildlife and cultural heritage is important in AONBs;
- Major development in AONBs should be refused unless it meets specific special tests.

3.7 In 2020 a JLP Supplementary Planning Guidance document was adopted by South Hams, West Devon and Plymouth Councils. It gives guidance on implementation of policies in the JLP. It also comments on how implementation of the JLP can play a role in supporting Climate Emergency and Biodiversity Emergency and actions towards low carbon solutions and carbon neutrality.

3.8 The Thriving Towns and Villages (TTV) approach set out in the Development Plan (JLP) is focused on achieving sustainable development and rural sustainability for the Main Towns of which Dartmouth is one of four in the South Hams. Building self-sufficiency and resilience of the local employment market to meet local needs and attract new sectors and investment is seen as part of creating this strategic outcome, set out in Strategic Objective SO7, as is enhancing the links between the Main Towns and the surrounding countryside to support healthy communities. The highest levels of growth are targeted at the Main Towns, with a view to this enhancing their role as service centres as well as provide for their own growth. Specifically for Dartmouth the Development Plan sets out a spatial priority SP1 which is included below.



JLP (2019) Spatial priorities (SP1) for development in Dartmouth

The plan seeks to enhance the vibrancy and sustainability of Dartmouth. This will include:

- 1. Providing for mixed use development to help meet local housing need and increase employment opportunities to support the long term resilience of the town.
- 2. Maintaining and strengthening the town's traditional marine industry and recreational / leisure offer.
- 3. Recognising and enhancing the relationship with the surrounding AONB.
- 4. Conserving and enhancing the town's historic and maritime character.
- 5. Maintaining the existing retail offer, protecting the integrity of the town centre and enhancing its character.
- 6. Identify the opportunities to invest in enhanced connections between Dartmouth town centre and Townstal.
- 7. Identify opportunities to secure and enhance ferry links across the River Dart.
- 8. Ensuring appropriate infrastructure is delivered alongside new development.
- 9. Working with relevant authorities to look for appropriate solutions to manage traffic flow in and around the town.

3.9 Separately, the JLP sets out its approach to economic development which is supportive of new and existing businesses and greater rural economic resilience. Policy DEV15 sets out where support for rural economy proposals would be relevant, including maintaining/expanding existing employment sites, supporting home working/business startups and improving internet connectivity.

3.10 SHDC does not have a current district-wide economic policy although a Corporate Plan with a section on the economy is expected. Its most recent strategy publications relate to the Council's own assets and their management or use. SHDC has in 2020 taken steps to create a business engagement framework which would provide a structured approach to communication between the Council and local businesses on economic development issues, support their effective representation within the Local Enterprise Partnership, Team Devon and facilitate the development of sector specific projects and support of economic strategies.



4.0 How the plan was prepared

4.1 The idea to prepare a Neighbourhood Plan for Dartmouth was first put forward in 2014. With support from the community a steering group was formed, membership of the group has evolved, and the latest membership includes three representatives of the Town Council mostly dating from 2019. There have been a number of engagement events held to identify the issues, consider proposals and policies to be incorporated in the Plan. This Plan has only been possible with considerable volunteer support, with many local residents participating in meetings, steering groups and internet based discussions. Since 2020 a consultant was employed to help progress and finalise the Plan and supplement this volunteer effort.

Date	Key Activities
September 2014	1 st meeting of the NP working Group and was restricted to Councillors.
October 2014	3 rd meeting was the first at which the public were invited
December 2014	Neighbourhood Plan Area Designated
February 2015	Open meeting with the Dartmouth and Kingswear Society
April 2016	Community Questionnaire issued to all households in the Parish
July 2016	Questionnaire responses received and collated
August 2016 to July	There were no further meetings during this period during which time the questionnaires
2017	were being analysed
July 2017	Public meeting that reorganised the working group and re-focussed the process
August to	Themed Topic Group meetings held.
November 2017	
December 2017 to	Limited progress by the Topic Groups
November 2018	
November 2018	Dartmouth Town Council resolved not to pursue the plan
July 2019 Dartmouth Town Council resolved to re-start the plan	
September 2019 New Steering Group and Topic Groups formed with support from the Town Co	
Spring 2020	New plan website launched
June-July 2020	Leaflets promoting the plan and inviting feedback issued
August 2020	Consultant appointed to support the Steering Group
October 2020	Steering Group briefed the Town Council on the progress of the plan and findings of the
	Topic Groups
October to	Topic Group Papers produced for each theme and form the basis of the Plan
November 2020	
December 2020 to	Business survey carried out
February 2021	
February 2021	First draft of plan presented to the NP Steering Group
March 2021	First draft of plan issued to the Town Council and key stakeholders
June 2021	Regulation 14 Pre-Submission Consultation Version of the Plan issued
July 2021	Regulation 14 draft approved by the Town Council
August to	Regulation 14 consultation
September 2021	
January 2022	Regulation 15 approved by the Town Council
February 2022	Regulation 15 submitted to SHDC

4.2 Plan timeline

All mapping in this document has been sourced from Parish Online. © Crown copyright and database right all rights reserved 100022628 2020© Contains Ordnance Survey data Crown Copyright and database right 2020



4.3 Summary of the community engagement responses and surveys

4.3.1 In 2016 a survey was delivered to all households in the Parish, it set out to establish which subjects people felt were important to be addressed in developing the Plan. A total of 3646 surveys were sent out including 538 second homes and around 600 businesses. 562 individual responses were received which is a high rate of return for this type of survey. 54% of the respondents were over the age of 65, 37% between 45 and 64 and 9% under 44, there were no responses from people under the age of 24. A full record and summary of the community responses is included in Appendix K1. 78% of the respondents were either 'very satisfied' or 'satisfied' with Dartmouth, 12% were 'neutral' and 10% were either 'dissatisfied' or 'very dissatisfied'. The community were asked what they liked or disliked about Dartmouth (responses are summarised in the earlier SWOT analysis). They were also asked what topics the plan should consider, and advice requested on any specific action, initiative or change they would like included. Set out below is a summary of the main areas that attracted comment. In brackets alongside the description of the theme is the number of specific points raised related to that subject concerned. The numbers include both comments and suggestions all of which have been considered by the Steering Group and the topic groups.

Theme	Issue raised by the community
Parking (783)	Better parking
	Review restrictions
	More car parking
	Resident only parking scheme
	Employee parking scheme
	Improve park and ride and make more affordable
	Restrict/ control coach influx
	Area to replace Little Cotton Caravan Park
	Herringbone parking along the Embankment
	Comprehensive parking survey
Transport, traffic and	Better bus routes locally and to major towns and cities
Pedestrians (1247)	Less reliance on the car
	Community bus service (like Bob the Bus-Totnes)
	Better accessibility
	Pedestrianise parts of the town centre
	Reduce HGVs in town
	Speed control in Victoria Road
	Shared car and pedestrian access in town centre
	Better link between steam railway and national network
	Electric vehicles
	Use more technology to control, traffic, parking.
	A pavement along Victoria Road up to College Way
	More cycle friendly
Second	More affordable housing for local people
Homes/Affordable	Restrictions on second homes
Housing/ Development	Better integration between Townstal and the historic town
(507)	Restrictions on holiday lettings
	Better design quality on the river side
	Housing to rent, not to buy
	More social care and homes for older people
Economy, Employment	Safeguard independent businesses
and Tourism (1078)	Improve facilities for tourists and extend the season

All mapping in this document has been sourced from Parish Online. © Crown copyright and database right all rights reserved 100022628 2020© Contains Ordnance Survey data Crown Copyright and database right 2020



	Business support for local people
	Affordable business premises
	Attract new businesses especially high tech.
	Better promotion of the town as a tourism destination
	Faster broadband and more internet based services
	BRNC play a more active role in the town
	Cruise ships help the economy
Shops, town centre and	Diverse range of shops
heritage (1046)	Raise the urban quality
	Keep the town's individuality and character
	Better signage
	More convenience shopping
	Repair and re-cycling café
	More seats on the riverside, others say fewer in Bayards Cove
	The Tourist Information Centre is crucial for the town
	Better public spaces by the Boat Float and improve appearance
	Regenerate Castle Estate
	More places to perform music
	Upgrade the market
	Fewer art shops
	Limit development to 3 stories
	Move Travis Perkins and introduce affordable housing
	Control development in the conservation area
Healthcare, Hospital,	Dartmouth hospital
Social Care, Health and	Another doctor's surgery
wellbeing (1240)	Re-provide hospital services
	New health and wellbeing centre
	A and E needed
	More facilities in the leisure centre
	More night classes
	Better support for the school
	Expand ambulance service
	Keep open air pool
	More formal sports up by the swimming pool
Natural Environment	Conservation of green spaces
Open spaces, and	More energy conservation and eco housing
waterside.(910)	Develop and improve Coronation Park (underground car park)
	Do not build on Coronation Park
	No development in the AONB
	Move bowling green (to Coronation Park)
	Stop building on good farmland
	Less light pollution, turn off streetlights earlier
	Protect the community Orchard
	Better facilities for boating/rowing
	Access to the water for all
	River and beach cleans
Education (397)	Training support
	Education and training during low season
	Language school
Rubbish/Seagulls/dog	Better recycling (continental style underground)
mess etc (51)	Dog mess
	Clean up the town
	Seagulls

All mapping in this document has been sourced from Parish Online. © Crown copyright and database right all rights reserved 100022628 2020©Contains Ordnance Survey data Crown Copyright and database right 2020



Miscellaneous (143)	Not a summer town only
	A town of two halves
	Close liaison between the BRNC and the town
	Free public toilets
	Consider all generations young and old
	Stop in-fighting
	Integrated joined up community leadership
	Criticisms of the District Council
	More transparency in project development
	More police presence in the evenings
	Why have a Neighbourhood Plan-do we want change?
	Review the MCTI recommendations
	Development of Jawbones
	Celebrate and acknowledge the number of voluntary groups
	Enhance the Undercliffe

4.3.2 The Neighbourhood Plan website has run a community feedback page since July 2020 This media which was promoted online and through leaflet distribution has identified a number of issues that informed the plan and is summarised in the following table:

Theme	Comment
Natural Environment	Address the risk of flooding in Lower Town
	Mitigate against air and water pollution
	Protect and maintain green spaces
	Support biodiversity
	Address climate change and reduce carbon
	Safeguard and improve
	Extensions to Public Rights of Way
	Countryside at risk
	Green Economy
	More local food production
	Promote Community and individual Renewable Energy
	Improve access to Sandquay Woods and other open spaces
	Nomination of Local Green Space including Coronation Park, Jawbones Beacon Park
	,Warfleet Creek, Sugary Green (leading down to. Sugary Cove) and Crosby Meadow
	Online petition of over 1600 people supporting Manor Gardens as Local Green
	Space.
Economy	Support small and start-up businesses
	Support edge of town employment space
	See separate business survey below
Transport	Secure underground parking in the town
Infrastructure	Residents parking scheme (some objections)
	Electric/ smart vehicles/buses/taxis/ferries
	Electric charging points in car parks
	Park, Walk and Ride
	Improve access to the coast path and countryside
	Complete footpath to Stoke Fleming
	Sustainable, frequent transport link from Park and Ride to town
	More local re-cycling
	Low energy streetlights/ control light pollution
Town Environment	Preservation of the Historic Environment
	Expand the museum
	Improve the shopping experience
	More pedestrian friendly and pedestrianisation

All mapping in this document has been sourced from Parish Online. © Crown copyright and database right all rights reserved 100022628 2020© Contains Ordnance Survey data Crown Copyright and database right 2020



	More outside dining Town information service hub linking services of the Dartmouth Visitor Centre (DVC) and library. Safeguard existing stone walls throughout the town Convert empty retail to housing Nomination of Local Heritage Assets including the DVC, Newcomen Engine, Piscatorie Statue, Crowthers Hill, Helicopter Control Tower and Water Tower
Housing	Affordable and Eco-friendly housing for local people
Health Wellbeing and Education	Training support Townstal community hall needs more support and funding
Other issues	A sense of community Better cohesion between the top and bottom of town Comments on the Planning White Paper (2020) Natural burial ground/ pet cemetery

4.3.3 The Plan has sought to engage with the local businesses as well as resident communities. There were extensive consultations with the local community in 2016. The Plan has also been able to benefit from a number of other surveys and studies initiated by others including the Development Plan. Since 2020, the key focus has been on the needs of existing businesses. To identify the most current concerns and opportunities, between late 2020 and early 2021 the group invited local businesses to complete a comprehensive survey. The full responses are included in Appendix K2 with a summary below;

- There were 41 responses, 32% categorised themselves leisure related and 27% hospitality;
- 46% of businesses considered themselves to be tourism focussed;
- 90% were local independent businesses;
- 70% of staff employed live in Dartmouth;
- Of those staff who commute 79% travel to work by car;
- The lack of affordable housing has a major impact to many recruiting and retaining staff;
- The lack of car parking and broadband speed are other factors holding back businesses;
- Shortage of access to appropriate training is an issue to many;
- Key factors affecting businesses locating in Dartmouth are the town's special qualities, access to a tourism economy and the lifestyle offered.

4.4 Inclusion, Diversity and Equality

The Steering Group has been keen to seek broad and inclusive representation from the community in the production of the Plan. Care has been taken throughout the preparation of this plan and the consultation process to engage as many members of the community as possible; these include residents, second homeowners, landowners, businesses, employees, and special interest groups. The Steering Group has been keen to obtain a broad perspective on equality and diversity matters and has endeavoured not to discriminate on grounds of race, gender, and disability or on any other grounds. All venues for events held were fully accessible. The consultation process has been adapted during the Covid pandemic relying predominantly on video conferencing however this has not compromised the measures to avoid discrimination.



5. About the town and parish of Dartmouth- key facts, background,

history and challenges for the future.

5.1 A Brief History of Dartmouth sourced from Dartmouth Conservation Area Appraisal (2013 South Hams District Council) and Wikipedia.

5.1.1 Dartmouth has a rich history as a port and commercial centre, and whilst attempts have been made to document the development of the town, there is limited referenced information available from which to draw an accurate picture of how this history influenced the physical growth of the town.¹ The earliest settlement of what is now the town of Dartmouth was on the flatter land at the top of the hill at Townstal, about a mile west of the shore. It is thought that the Normans were the first to appreciate fully the fine natural harbour of Dartmouth, placed so conveniently opposite the Channel Islands and Normandy, and it seems likely that they brought over Frenchmen to build houses and port facilities. The names of the tenants in the earliest deeds of the town were French, not English.

5.1.2 During the Middle Ages to either side of the Creek, at the foot of the two spurs dropping from Townstal Hill to the river, two small fishing hamlets grew. The two hamlets were physically separated by a large inlet (known as the Mill Pool) running along the line of North Ford Road and South Ford Road. The northern hamlet was known as Hardness and the southern one Clifton. The first houses were built along the steep slopes above the high tide line. Development was restricted by the lack of suitable land and the difficulty of access down the steep routes to the water's edge. At this time, water was the predominant mode of transport. The history of the physical growth of the town is reflected in the changes in the quay frontage. Changes began in the 13th C with the damming of the inlet between Hardness and Clifton-Dartmouth, thus harnessing the tide to run a mill. Over subsequent centuries, especially the 19th, large quantities of land were reclaimed from the river to build a port that was accessible from the land. Land reclamation continued into the 20th C, the quay gradually expanding and widening to meet the changing development requirements of the town and to prevent flooding.

5.1.3 Between the 12th and 14thC Dartmouth was a commercial and military port, linked with Henry I's acquisition of the South West provinces of France and the wine trade. A fleet of more than 150 ships carrying around 13,000 troops departed from Warfleet Creek in May 1147, ready for the Second Crusade. Warfleet Creek proved its worth again in April 1190, when Richard the Lionheart sent his fleet of 30-40 warships from Dartmouth to join the Third Crusade. Due to its prominent position at the mouth of the River Dart, sea defences are a distinctive feature of the shore-line and are thought to date back to the late 15thC. The Town has seen many periods of growth; the Newfoundland fishing trade and the renewed growth of the cloth trade fuelled expansion from the late 16th to mid 17thC. Buildings such as the Butterwalk and those along the Quay, date from this time (most now with later frontages).

¹ Historical Information has drawn largely from R Freeman, 'Dartmouth and its Neighbours', (London: Phillimore,) 1990 republished in 2007 with additional material by Richard Webb, Publisher, Dartmouth.

All mapping in this document has been sourced from Parish Online. © Crown copyright and database right all rights reserved 100022628 2020© Contains Ordnance Survey data Crown Copyright and database right 2020



The port was naturally of great significance during the Civil War. The Royalist forces captured the town in 1643 and considerably strengthened the defences, but nevertheless the port finally capitulated to the Parliamentarians in 1646.

5.1.4 The building of the Embankment left a section of river isolated between Spithead and the New Ground, known as The Boatfloat, and is linked to the river by a bridge for small vessels under the road. The coming of steam ships led to Dartmouth being used as a bunkering port, with coal being brought in by ship or train. Coal lumpers were members of gangs, who competed to bunker the ships by racing to be first to a ship. This led to the men living as close as possible to the river, and their tenements became grossly overcrowded, with the families living in slum conditions, with up to 15 families in one house, one family to a room. The area to the north of Ridge Hill was a shallow and muddy bay ("Coombe Mud") with a narrow road running along the shore linking with the Higher Ferry. The mud was a dumping ground for vessels, including a submarine. The reclamation was completed in 1937 by the extension of the Embankment and the reclamation of the mud behind it, which became Coronation Park.

5.1.5 In the 1920s, aided by government grants, the council made a start on clearing the slums. This was aided by the decline in the use of coal as a fuel for ships. The slums were demolished, and the inhabitants were rehoused in new houses in the Britannia Avenue area, to the west of the old village or hamlet of Townstal. The process was interrupted by the Second World War but was resumed with the construction of prefabs and later more houses. Community facilities were minimal at first, but a central area was reserved for a church, which was used by the Baptists and opened in 1954, together with a speedway track. The latter was later used for housing, but a new community centre was opened nearby, together with a leisure centre, an outdoor swimming pool, and later an indoor pool, and supermarkets, light industrial units were also constructed. Between 1985 and 1990 the Embankment was widened by 6 metres and raised to prevent flooding at spring tides. A tidal lock gate was provided at the Boatfloat bridge, which could be closed at such times.

5.1.6 All the above historical developments left an impression on the town. The former settlement of Hardness was associated with the ship building industry, and wealth generated by the town's merchants was often invested in buildings. Merchant houses survive today in several streets, including Duke Street, Anzac Street, and Fairfax Place. The Street layout and land reclamation projects were a product of the changing trading requirements of the port. Historically, access to the town was by sea, resulting in narrow streets, which were not designed for vehicles. Ease of access through the town relied upon the series of vertical paths that connect the layers of buildings vertically, in contrast to the horizontal streets that follow the contours. Freight from the hinterland was brought to the town by pack-horse, resulting in steeply stepped, narrow roads between houses that were tightly packed to use the small amount of building land available.

5.1.7 The influence of the military on Dartmouth is considerable. From the 16th C artillery fort at Bayard's Cove Castle through to the Britannia Royal Naval College, the impact of the military can be seen in many places. To the south of the town (and outside the conservation area), the 14th C Dartmouth Castle was later refortified by Henry VIII, whilst the Gallants Bower earthworks above this were constructed by Royalists in 1645 during the English Civil War.



Evidence for military remains from these periods may also be found in the town. As a harbour and embarkation point, as well as a defended settlement, the town has been used by the military for centuries. Dartmouth has been an important defended site and an important location for artillery. From the medieval period, through the Tudor, Civil War, Victorian and World War II periods, evidence of coastal artillery may still be found. The Embankments were built out with ramps during World War II, and together with the slipway at the Higher Ferry, enabled vehicles to board US landing ships prior to and during the D-Day campaign. Opposite Dartmouth, Kingswear has medieval castles at Gommerock (little now remains of this) and Kingswear Castle, as well as more modern military fortifications such as the Torpedo battery built in 1940.

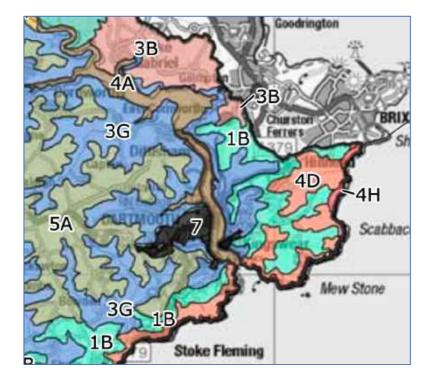
5.1.8 The Royal National Lifeboat Institution (RNLI) opened a lifeboat station at the Sand Quay in 1878, but it was closed in 1896 during this time only one effective rescue was made. An inshore lifeboat station was opened in 2007 after being closed for 111 years operating a D class boat and in 2020 a larger B class was installed afloat off the Low Water Landings. The station is of strategic importance for the safety of recreational and commercial craft.

5.1.9 Paintings and photographic records show Dartmouth Quay to have been a busy place in the past. Today, the activity is still present in the form of tourists and yachts attracted by the sheltered location, the charm of the town and good sailing.

5.2 The green environment

5.2.1 This plan presents an opportunity at a pivotal moment, when we can collectively consider the importance of our green environment, assess the risks to it and decide what action to take to protect ourselves, the town and our environment. Clearly, a collaborative approach must be taken, locally, regionally, nationally and internationally. The climate is not restricted by parish boundaries; carbon emissions and pollution produced by one area affects another. Issues of climate change and diminished biodiversity are interlinked; it is in everyone's interest to follow recommended strategies, led by science and environmental experts, in order to tackle both simultaneously.





5.2.2 The landscape character of the Parish

Map 2 South Hams Landscape Character types (LCT) for the area² The LCTs for the plan area are illustrated in greater detail in Map 2 included in the Appendix and evidence base.

Few towns can offer the returning resident or visitor more dramatic setting for a town as Dartmouth which has been moulded by the natural environment. Approaching from the sea the Undeveloped Coast within the South Devon Heritage coastline stretches westwards to Warren Point and cove, and the cliffs (South Hams Landscape Character Type 4H) and open coastal plateau landscape (LCT 1B) carry the South West Coastal Path, a national trail along a landscape designated as County Wildlife Sites (CWS) from Redlap in the west to the Dart estuary within the town. The agricultural land behind this protected fringe is a hot spot for the cirl bunting, an endangered species. Closer to the mouth of the Dart estuary Coastal Slopes and Combes (LCT 4D), covered in broadleaf woodland encircle the historic collection of castles protecting the harbour entrance. The heritage coast continues into the estuary (LCT 4A), past Gallants Bower, another CWS and to the parish boundary within Old Mill Creek, itself a CWS. The landscape is broken by River Valley Slopes and Combes (LCT 3G) entering the river Dart at Warfleet and Old Mill Creek. Once within the bight the vista broadens to include the townscape and the historic buildings of the Britannia Royal Naval College (BRNC). At this point the views enjoyed by the seafarers open to those approaching Dartmouth by the 3 ferries crossing the Dart from Kingswear. The charm of the Historic town (LCT 7) is augmented by the encircling woodland and agricultural land to the South and West and to the North by the open green spaces surrounding the BRNC, creating a natural amphitheatre within which the town nestles, a feature recognised as important in the Development Plan Supplementary Planning

² Landscape Character Assessment for South Hams and West Devon Feb 2017- LUC

All mapping in this document has been sourced from Parish Online. © Crown copyright and database right all rights reserved 100022628 2020© Contains Ordnance Survey data Crown Copyright and database right 2020



Guidance (New Work in Conservation Areas – SPG notes 2001). Much of the present town lies on land reclaimed during the 16th to the 19th century, and at low water remnants of the original mud flats are evident at Bayards Cove, which would still be recognisable to the Pilgrim Fathers who left from here to settle in America 400 years ago, and along the North embankment and extensively within Old Mill Creek.

5.2.3 South Devon AONB

All of the Parish land visible from the sea and river, including the Heritage Coast and land within the river Dart from the HW mark to the skyline, lies within the South Devon AONB (map 1). Indeed, almost two thirds (63%) of the Parish lies within the South Devon AONB. The landscape character policies of the current South Devon AONB Management Plan (Appendix L2) clearly define the special qualities to be respected if development is considered in settlements like Dartmouth within the AONB including;-

- Maintaining and enhancing the levels of tranquility to further ensure this special quality is not further devalued, Policy Lan/P4;
- The importance of the existing skyline and need to protect this against the visual intrusion of insensitive buildings and infrastructure, Lan/P5;
- Protecting long uninterrupted views of the open undeveloped seascape, Lan/P6;
- Help maintain the rural quality and character and the overall setting of the AONB Lan/P7.

5.2.4 Locally Important Views

There are a number of views across Dartmouth viewed from public land and routes that are considered by the community as locally important. The views to the settlements, River Dart, natural and historic features should be safeguarded and respected in all future development within the Plan area. The views identified help define the landscape character of the AONB as outlined in the latest AONB Management Plan (Policy Lan/P6)



Locally Important View V47 from Yorke Road



5.2.5 Undeveloped Coast and Heritage Coast

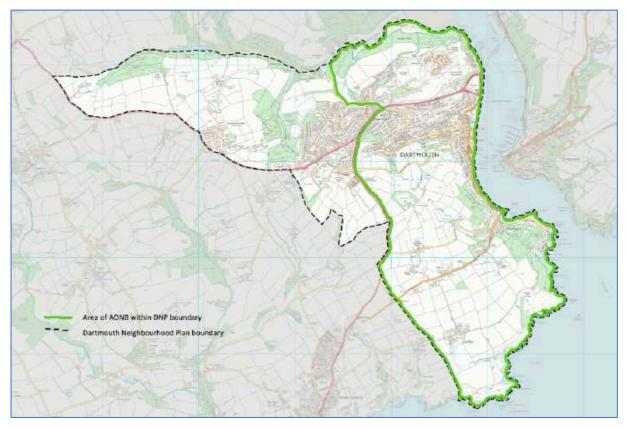
Development Plan (JLP) policy DEV 24 is the starting point for ensuring that development does not have a detrimental effect on the Undeveloped Coast and Heritage Coast designations in the Plan area. In their guidance ³ the Devon Landscape Policy Group set out a series of principles to help maintain the character of Devon's Undeveloped Coast (DUC)- refer to Map 6. They stated that the DUC 'should be treated as a designation and be defined on policy maps within Local, Neighbourhood and Marine Plans', and that the DUC 'should be regarded as a finite resource for the enjoyment of everyone now and in the future. Local, Neighbourhood and Marine Plans should therefore include strongly-worded planning policies that establish a presumption against development within or affecting Devon's Undeveloped Coast unless it can be successfully demonstrated that it satisfies all of the following criteria; -

• Maintain the intrinsic character of the landscapes affected:

• Protect and enhance valued landscapes affected, giving great weight to conserving landscape and scenic beauty in National Parks, AONBs and Devon's Heritage Coasts;

• Cannot be accommodated reasonably outside the undeveloped coast; and

• Take opportunities available, where reasonable, for improving public access to and enjoyment of the coast.'



Map 3 Extent of the South Devon AONB designation within the Parish

³ Devon Landscape Policy Group Guidance note 3 November 2013

All mapping in this document has been sourced from Parish Online. © Crown copyright and database right all rights reserved 100022628 2020© Contains Ordnance Survey data Crown Copyright and database right 2020



The coastline of the parish forms part of the South Devon Heritage Coast defined by Natural England (see Map 5). There is no statutory designation process for this. Natural England defines the national purpose of Heritage Coasts as including the conservation of their natural beauty, their marine flora and fauna and their heritage features. This plan sets out to retain the character of the undeveloped coast, protecting and enhancing its distinctive landscapes, particularly in areas defined as Heritage Coast.

5.2.6 Wildlife, Biodiversity and a Green Matrix

The area covered by Dartmouth's Neighbourhood Plan - next to the sea and along a large estuary with a backdrop of hills cut through by small coombes - ensures that it has a diverse flora and fauna. The mix of urban, rural, and maritime environments provides habitat for a range of resident species and its position on the south coast makes the area important for migratory species moving between mainland Europe and the British Isles and points further afield. The seven landscape character types and sub-types found in the plan area reflect its underlying geology. Different sorts of habitat occur within each type of landscape, creating a complex, green matrix in which plants and animals establish themselves, and through which they spread or move. The core areas of a matrix include such habitats as woodland and grassland, but also urban parks and gardens. Some may enjoy legal protection and require particular types of management. However, the routes through the matrix are also of principal concern and may not enjoy the same level of protection. They may be more or less permeable, either helping or hindering movement according to the particular capabilities of a species. The connectivity within a matrix may be structural (i.e. core areas of habitat physically linked, for example, by hedgerows, banks or streams, so that species can pass along them) or functional (i.e. permeable areas that species can pass through to get from one habitat to another, for example, open fields or urban gardens). This connectivity mitigates habitat fragmentation which is a contributory cause of loss in biodiversity. It should be noted that the Plan area is within the Greater Horseshoe Bat sustenance zone for the South Hams SAC, and the Plan takes this into consideration. A description of the Dartmouth green matrix with core sites of high biodiversity value and their principal means of connection is contained in Appendix E1 and illustrated in Map 7.

5.2.7 Open Space

As long ago as 2004 The Dartmouth Community Plan for the Market and Coastal Towns initiative (MCTi)⁴ had as one of its objectives the protection and enhancement of the *"natural environment of the area"*. More recently the survey undertaken in 2016 confirmed the priority given to *"Green spaces and Nature"* by the Dartmouth community. This topic was the 4th highest in importance amongst the topics identified in the survey. Whilst Dartmouth has been considered to have an adequate network of open spaces which provide such cover there is a recognised deficiency in the provision of 2ha sites within 300m within Dartmouth (South Hams Green Infrastructure Framework 2015). In addition, growing concerns regarding obesity in adults and children have added emphasis to this provision such that all present facilities merit protection and opportunities to enhance provision should be sought (South Hams District Council, Open Space, Sport and Recreation (OSSR) Study 2017). Whilst the Cotton development lies outside the Parish its road access, public transport and geographical location

⁴ MCTI 2004 Dartmouth Final Report included as Appendix M1

All mapping in this document has been sourced from Parish Online. © Crown copyright and database right all rights reserved 100022628 2020© Contains Ordnance Survey data Crown Copyright and database right 2020



will cause the population residing there to look to Dartmouth for its recreational and sporting needs. An inventory of the existing open spaces network is included in the Appendices as Green space, environment and community Table 1 and in Map 7 below.

5.2.8 Climate Change Mitigation

The environmental policies of this Plan support the principle of adopting nature-based solutions to address climate change. Safeguarding and restoring biodiversity, restoration of habitats, supporting local food production, flood risk reduction, promoting a green economy and reinforcing the green infrastructure network of the Parish will all provide essential benefits to local people. In July 2019, SHDC declared a Climate Change and Biodiversity Emergency, recognising that urgent action needs to be taken to reduce carbon emissions and protect ecosystems and wildlife. Many Dartmouth residents and businesses have good reason to be concerned about the effects of climate change, especially young people who will inherit this issue. From the start of the plan period there has been a sharp increase in the frequency and severity of extreme weather events over previous years; including gales, snow, prolonged heavy rainfall, and drought. Most people who live or work in the plan area have been affected by these accelerating climatic changes; by work days lost, reduction of tourist visits to the town, schools, shops and business closures, damage to garden structures, trees and roofs, road closures or diversions, damage to farm crops, or distressed livestock. The higher areas of the town including the residential area of Townstal, are exposed to more storms and gales from all directions; these are increasing in strength and frequency and reaching 60-80 mph. The lower town is more sheltered from the dominant north/east and prevailing westerly winds, they are more likely to be at risk of flooding and soil erosion due to rising river level, heavy rainfall, from 'urban runoff' through streets and the runoff from farmland on the hills. One of Dartmouth's three seaward coves, Compass Cove, is now closed due to a landslide. The River Dart's tidal waters are encroaching on town's embankment and adjacent properties. The river flooded 45 times between 2015-2020. By the end of the plan period, the river may already have risen significantly. DCC has set up various initiatives: Devon Climate Emergency Response Group, a Net-Zero Task Force which is deciding a realistic target for net zero emissions, using specialist knowledge to produce an evidence-led Devon Carbon Plan. Another initiative, the <u>Climate Impacts Group</u> is using its collective knowledge to create a Devon Adaptation Plan. This will consider how Devon and its citizens can adapt to living in a warmer world, aiming to "create a resilient, net-zero carbon Devon - where people and nature thrive." It stresses: "Achieving this will require collaborative action from everyone across Devon".

5.3 Economy, Jobs and training

5.3.1 Dartmouth is a key service centre for South Hams providing shopping, primary education, employment, medical and professional services. There are limited employment opportunities in the surrounding rural area and the large proportion of current employment opportunities are further afield in Torbay, Totnes and, even, Exeter and Plymouth. A small number of people commute to London. Whilst there are limited opportunities to commute by non-car modes, inevitably, the majority of people working away from Dartmouth will travel to work by car. A key objective of the Plan is to ensure that the town's economy aims at being more sustainable. Central to this will be the creation of more high value, full time jobs which offer opportunities for local people which, in the longer term, will reduce a dependence on outward commuting. The plan will focus upon the need to increase opportunities and will



encourage start-up and growing businesses in the interests of existing and emerging business owners, of the resident community and young people hoping to establish themselves in high skill, well paid, sustainable jobs. This plan does not support the loss of any existing employment opportunities and the buildings and sites associated with them.

5.3.2 A retail and leisure study by consultants PBA in 2017 prepared as evidence for the Development Plan and included as Appendix M2 emphasised the important market town role that Dartmouth plays for its wider hinterland. The principle that Dartmouth has a wider economic and social hinterland and that building upon existing tourism provision to enhance out of season attraction to the town has informed the policies of this plan. The PBA study also recognises that access to Dartmouth town centre is one of the main issues affecting the economic sustainability of the town, this is addressed in the transport and infrastructure section of this plan.

Strengths		Opportunities	
•	Attractive harbour and seafront Strong tourism industry and facilities to cater to tourist and visitor demand High quality built form, including well maintained historic timber framed buildings	 Build upon existing strength of the tourism industry to support the local economy Attract tourism from further afield through increasing tourism offer 	
We	eaknesses	Threats	
•	Inadequate provision of public car parking Relatively incoherent network of streets, with poor street signage on smaller streets Minimal leisure uses for existing residents, due to existing leisure uses targeted towards tourism industry	 Failure to cater for local needs through over representation of shops and services targeted towards tourism demand Decline of tourism pull due to relative inaccessibility of the town centre (driven by poor parking provision) Competing tourist demand from more accessible or 'up and coming' town centres in SHDC 	

SWOT Analysis of Dartmouth Town Centre (Retail and Leisure Study) PBA Consultants February 2017

5.3.3 This plan supports the actions of the Interim Devon Carbon Plan⁵ and the Heart of the South West Local Enterprise Partnership (HotSWLEP), to put clean, green and inclusive growth at the heart of the local economic strategy. This plan recognises the transformational change taking place in the global and local economies, in order to address climate change and the rise of new employment. The HotSWLEP runs the Devon Growth Hub, which supports start-ups of

⁵ <u>https://www.devonclimateemergency.org.uk/interimcarbonplan/</u>

All mapping in this document has been sourced from Parish Online. © Crown copyright and database right all rights reserved 100022628 2020© Contains Ordnance Survey data Crown Copyright and database right 2020



any low carbon businesses. This plan identifies the types of employment that contribute to the economy as a whole and particularly the green economy which include;-

- High tech electronics
- A marine cluster including specialist research with local universities
- Climate and environmental science research linking to the Met Office in Exeter
- Healthcare research
- Clean and renewable energy installations and research

The UK Clean Growth Strategy suggests that the low-carbon sector has the potential to create up to 700,000 jobs across England by 2030; nearly half of these jobs will be in clean electricity generation and low-carbon heat manufacture and installation, a fifth will be in energy efficiency equipment installation, a further fifth in low-carbon services (finance, IT, legal) and the remainder in manufacturing low-emission vehicles and the associated infrastructure.

5.3.4 The town does recognise that overdependence on tourism in the future may compromise its long term sustainability. This plan sets out to support opportunities to develop emerging markets with considerable potential for diversification of the economy, without compromising tourism.

5.3.5 The town has a wealth of activities throughout the year, most notably the Dartmouth Royal Regatta, which has been in existence since 1834 and became the Royal Regatta in 1856 and the Port of Dartmouth Royal Regatta in 1895, towards the end of the 20th century, new initiatives resulted in more annual events including food and music festivals. Most services and facilities, particularly, those meeting the needs of tourists are located in the lower town with two larger supermarkets, leisure centre and most industry located in Townsal, in the upper town.

5.3.6 Dartmouth has an ageing population which will present two key problems over the plan period. It will almost certainly generate increasing demand for services to meet the specific needs of that ageing population and it will, without significant interventions, not have an indigenous population fully able to meet existing and emerging needs going forward.

5.3.7 Drawing on the 2011 census, of the residents aged between 16 and 74 (of which there are 4192 in Dartmouth), 2907 residents (69 %) were available to work. Of these 34% were full time employees, 15% were part-time employees, 16% were self- employed. 2.4% of residents were unemployed which is similar to the district and 7.4% across England. Covid will affect these statistics in the short / medium term. There may be permanent changes to the local, and indeed national labour market. The plan sets out to support existing employees in their current roles and to reposition people to take advantage of emerging opportunities.

5.3.8 69% of residents in Dartmouth (source 2011 census) are economically active (classified as aged between 16 and 74). Of those aged over 16, 29% of the population of the town has NVQ Level 4 or above, compared to 46% in South Hams and 34% in England. The number of people in Dartmouth with no formal qualifications at all stands at 21%. The 2011 Census



highlights the significant role played by retail, accommodation services, construction and public services, likely principally defence. Whilst the health and social care element might have reduced as a result of NHS restructuring, it is probable that the broad percentages in the key areas have remained broadly constant.

5.3.9 In the context of this plan past and current statistics on working from home and travelling to working would be misleading as work patterns have been enforced during the Covid pandemic. It is expected that post Covid work practices will change with opportunities for more home working and the frequency and mode of travelling to work might also change.

5.4 Transport and Infrastructure

5.4.1 Dartmouth is a small town with significant visitor numbers but beset by difficulties in terms of general access getting to the Lower Town, and access within the Lower Town, especially the historic core next to the estuary. The main road access is from the A3122 which links into the A379 Totnes to Kingsbridge route. This provides for the majority of vehicles requiring access to Dartmouth from the national network. Freight and distribution vehicles either stay in the Upper Town where the main industrial and shopping facilities are located or they proceed on to the Lower Town, mainly along College Way. The latter is a good quality road, leading to the Embankment and, thence, to the Lower Town, and tightly built- up area of mixed shops, businesses and houses in mainly narrow streets.

5.4.2 Vehicle access is also provided from the two ferries crossing the Dart Estuary. The current Higher Ferry is guided by a cable system. It can accommodate larger vehicles, such as coaches, but not large lorries. It operates between the northern end of the Embankment, at the end of College Way, and the continuation of the A379, leading into the Torbay urban area. This route is used for students studying at Churston Grammar School and South Devon College as well transport to Torbay Hospital. In turn, this now provides an alternative access to the national road network –onto the A380 and A38. On leaving the Ferry vehicles either travel along the Embankment into Lower Town or drive up College Way to the Upper Town or onwards out of Dartmouth. The second ferry -the Lower Ferry -serves a more local purpose, linking Dartmouth with the village of Kingswear. This is a small ferry able to take 8-10 cars and smaller commercial vehicles. On arriving on the Dartmouth side, the vehicles are immediately in the close built-up area of the Lower Town. Queuing for access to the Ferry on the Dartmouth side is along the South Embankment, an occasional issue with high traffic volumes in the main holiday season. Passenger ferries also link the town to Kingswear as well as ones to Totnes and Dittisham/ Greenway Quay. A second passenger ferry service to Dartmouth is planned to be provided as part of the Noss Marina development with associated car parking.

5.4.3 There is a railway station at Kingswear in the adjoining parish served by a passenger ferry across the river Dart with a direct line to the mainline station at Paignton which links to the national rail network. Tourist trains are available in season but there is a long held aspiration to have a regular normal non-tourist service.

5.4.4 Bus services are infrequent and as follows:

All mapping in this document has been sourced from Parish Online. © Crown copyright and database right all rights reserved 100022628 2020© Contains Ordnance Survey data Crown Copyright and database right 2020



- A service to Totnes and beyond an hourly and part 2 hourly weekday service of 8 buses operating between 6 am and 6.25 pm
- The coastal route from Dartmouth to Kingsbridge and then onto Plymouth –a broadly hourly weekday service between 5 am and 5.15 pm
- A local service between Lower Town and the residential areas of the Upper Town -—Townstal. This operates a weekday service on a half hourly basis from 7.30 am to 11.30 pm

In addition, there is a seasonal (April to October) service linking the Town Centre with the Park and Ride. It is a seasonal service operating between Easter and the end of October (on a 20 minute frequency) with occasional out of season services for the Music, Food and Regatta Festivals. The weekday service runs from 8am to 7pm.South Hams District Council working in partnership with First Devon and Cornwall operates the bus service which comes into the car park to collect and drop off passengers. The service runs from the car park just outside Dartmouth on the A3122, where it joins with the A379 by the Lidl supermarket, to Dartmouth town centre. The rear part of the Park & Ride location is to be developed with a Health and Well-Being Centre. All bus services arrive and depart from the North Embankment adjoining the Boat Float in the Lower Town. The bus stops also serve as dropping off and picking up points for the numerous coaches which provide trips to include Dartmouth. These coaches mainly serve visitors staying in hotels in the Torbay area, but also from further afield.

5.5 Marine transport and harbour activity

5.5.1 The river Dart provides a key transport link with other local towns and villages. It is a major source of employment based around servicing commercial activity such as construction and fishing, recreational boating, transport links and tourism. Those arriving in Dartmouth by water contribute a significant part of the income for the town as do those attracted by the opportunity to take part in water-based activities ranging from swimming through paddle boarding up to international yachting events.

5.5.2 The Dart Harbour and Navigation Authority (Dart Harbour) has a statutory responsibility for most activities in the river and works closely with various bodies representing the interests of users, statutory authorities, local authorities and Town Councils, the Duchy of Cornwall and individuals. It offers a range of services which benefit users of the river and the local economy ranging from the provision and maintenance of moorings to pilotage for larger vessels coming into and out of Dartmouth (e.g. cruise ships and super yachts) and suitable landing and embarkation facilities. It is in itself a significant employer in the town. This plan supports the objectives of the Dart Harbour Strategic Plan

https://www.dartharbour.org/wp-content/uploads/2019/05/Strategic-Plan-Lo-Res-2016-

<u>2026.pdf</u> Various initiatives are underway with the intention to enhance accessibility to the river. These include improving access for those with limited mobility arriving by boat and providing connectivity between Dartmouth and the new facilities being created at Noss Marina. Another initiative under the guidance of a charitable trust is the potential development of an improved public slipway to assist users to launch and retrieve small to medium sized vessels.



5.6 Town and historic environment

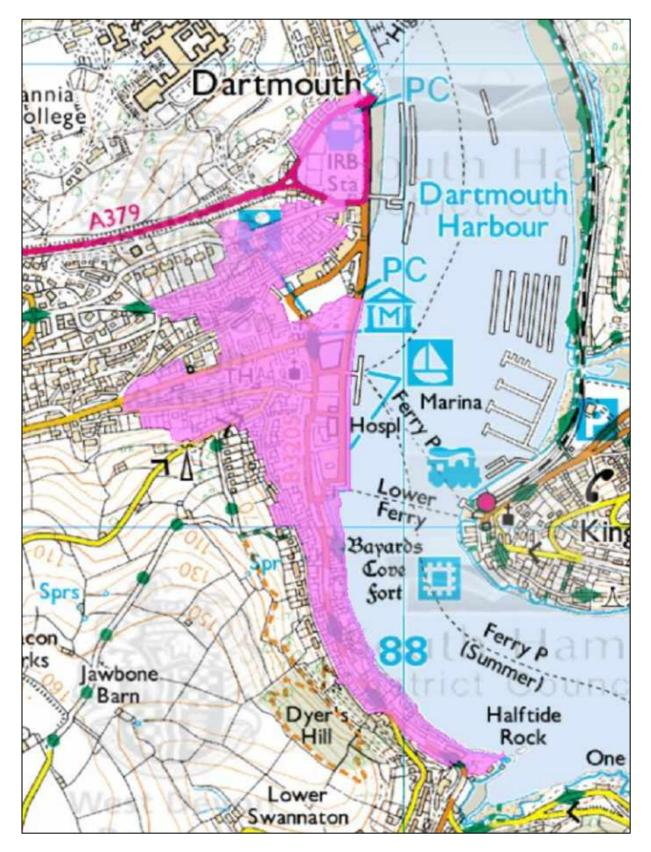
5.6.1 Dartmouth's rich historic environment, its buildings, archaeological sites, landscapes and streetscapes, is exceptional in its quality and diversity. Making the most of our historic environment - protecting and enhancing it for everyone's enjoyment, making it more accessible for the social, economic and health benefits this can bring - is therefore an important part of this Plan.

The position of Dartmouth at the mouth of the river Dart is of such strategic military and commercial importance, and its sheltered natural harbour so perfect, that it developed into an important town from the Middle Ages on, despite being inaccessible to wheeled transport until the 19thcentury. While it addresses the water, Dartmouth is a town of intimate spaces, unexpected flights of steps or pathways and steep, narrow streets with architectural jewels like St Saviours Church or the houses of the Butterwalk set amongst them. As the medieval town grew, development tended to follow the contours of the steep valley sides giving much of the town a terraced form and affording dramatic views of the estuary from the streets and the houses built along them.

Source: SHDC Dartmouth Conservation Appraisal 2013

5.6.2 Dartmouth's conservation area contains many heritage and non-heritage assets as well as a number of unique historical, green and urban spaces which require protection, enhancement and conservation. The Dartmouth Conservation Area appraisal 2013 study (Appendix L1) undertaken by SHDC set out to explain what makes the Dartmouth Conservation Area special, what needs to be conserved and what needs to be improved. This appraisal document is still very relevant and is the bedrock of the heritage and town environment policies of this plan. The town and historic environment policies of this plan build and on help deliver the recommendations of the conservation area appraisal.





Map 4 Dartmouth Conservation Area shaded pink

All mapping in this document has been sourced from Parish Online. © Crown copyright and database right all rights reserved 100022628 2020© Contains Ordnance Survey data Crown Copyright and database right 2020



5.6.3 It is important to achieve a high level of design quality that makes a positive contribution to the historic environment and the conservation areas of Dartmouth. The SHDC Supplementary Planning Document 2020 Appendix 5 outlines the design principles to be adopted in conservation areas and these are supported by the Dartmouth Neighbourhood Plan.

5.7 Housing

5.7.1 To thrive as a coastal market town in the future, as a place to live, work and visit, Dartmouth will require a diverse and balanced population and age structure. Any new housing must reflect, therefore, the needs of such a population. The plan area is constrained topographically, with very few sites within the lower town suitable for the delivery of new homes. As such, any sizeable growth to support the future needs of the town will continue to the south-west of the town centre. Although the Dartmouth population has remained relatively static (Dartmouth Population in 2001 census 5,504 - Dartmouth Population in 2011 census **5,605**) as with many coastal communities Dartmouth has an ageing population with households becoming smaller and the number of families decreasing. the ONS produces midyear population estimates for parishes throughout the country. The mid-2019 population estimate for Dartmouth parish is 5,427 indicating population decline of around 178 individuals since 2011. This level of population decline (3.2%) is broadly consistent with the lack of growth in the number of dwellings in residential use, along with the trends of under occupation, second homes and population ageing. The decline would be addressed by a growth in specialist housing for older people, single person households, couples without children and lone parents. There is, therefore, an increasing requirement for smaller houses, whether because of demographics, the requirement to downsize or issues of affordability.

5.7.2 The Housing Needs Assessment 2021 prepared for this Plan and included as Appendix N states that Dartmouth in particular and South Hams generally, is an expensive area with local people increasingly unable to afford local house prices. Local earnings have not kept pace with house prices in the South Hams area with the affordability ratio now standing at 11 (earnings to house price ratio) for both median and lower quartile earners.

5.8 Health and Wellbeing

5.8.1 In terms of healthcare provision the resident population quoted above increases to about 8,000 based on temporary visitor registrations with the sole GP practice located in Victoria Road. The additional registered numbers also come from surrounding parishes. During the tourist season day visitors can result in around a further 12/15,000 people in the town at peak times. Many arrive by coach or ferry. Short term occupants of furnished holiday lets are not included in these estimates. Following the creation of Torbay and South Devon NHS Foundation Trust (TSDNHSFT) as an integrated care organisation combining acute and community services, a new model of care has been developed which seeks to support individuals as close to their home as possible. A consultation led by South Devon CCG in 2016 resulted in the decision to close Dartmouth Cottage Hospital.

5.8.2 At the moment, TSDNHSFT provides a limited range of services in the Dartmouth Clinic in the centre of town at Zion Place and two intermediate care beds are commissioned from the Beacon Park care home. There are also two pharmacies operating in the centre of town. A new £4.8m H&WC is under construction on the park and ride overflow car park at the top



of the town. This is due for completion in late summer 2022. This will house the Dartmouth Medical Centre (GP Practice), services provided by TSDNHSFT, Dartmouth Caring's voluntary operations, a retail pharmacy, and a cafe. This will help secure greater integration of health services locally as envisaged by the model of care. However, residents and visitors to the town will continue to need to travel for minor injuries (Totnes – currently temporarily closed due to Covid -19 pressures), urgent treatment (Newton Abbot) and accident and emergency (Torbay Hospital). The town is served by an existing Ambulance Station and Devon Air Ambulance can land at Coronation Park. The nearest District General Hospital is located in Torquay.

5.9 Education

The main education provision for all school age pupils is through the Education South West (ESW)Trust, a multi-Academy Trust which runs the Dartmouth Academy an all-through school, providing for pupils from age range 3 to16 (nursery, primary and secondary), and located on the edge of the Upper Town. St John the Baptist Primary School is the other school in Dartmouth catering for pupils below secondary school age. The Academy (September 2020) has around 450 pupils on roll. Current buildings are designed for a roll of 650+ In September 2017, Dartmouth Academy received a full OFSTED inspection, and was graded as overall 'good'. Partly as a result of this, secondary school numbers are starting to grow. At age 16+ school leavers from Dartmouth generally attend on one of South Devon College (for vocational and practical studies), or Kingsbridge Community College (to study A level or equivalent gualifications). Small numbers of students choose to travel to Totnes, Exeter or Churston for sixth form education. Sixth form provision in Dartmouth is not considered viable. About twothirds of its pupils live locally (predominantly in Townstal). Two buses, paid for by the Academy transport students from Torbay. The school reports no particular problems with pupil transport at the present time. Good use is made of local leisure facilities, and there are strong links with BRNC for sports and outdoor activities.

5.10 Britannia Royal Naval College (BRNC)

Beginning in 1863 the training hulks Britannia and Hindostan were moored on the river side of a hilly peninsula called Mount Boone which from 1873 formed part of the Raleigh Estate https://www.raleighestate.co.uk and was established by Edward Walter Raleigh in his will. The present buildings on land at Mount Boone acquired from the Raleigh Estate date from 1905, the architect was Sir George Aston Webb, whose previous commissions included Admiralty Arch and the East Front of Buckingham Palace. The foundation stone was laid by King Edward VII in March 1902 and the first cadets entered the College three years later. The bombing of the College in September 1942 forced a change in training policy and both staff and students were evacuated to Eaton Hall, Cheshire, until the end of the war. Bomb damage sustained to the guarterdeck in 1942 The Royal Naval College re-opened in September 1946 and although structurally it remained unchanged, the number and character of its courses was greatly expanded. By the mid-seventies the number of graduate entrants had significantly increased. The tradition by which the sons of our Monarchy attend BRNC goes back to the time of Queen Victoria. The late HRH Prince Phillip studied there and of the present Royal family, Prince Charles and the Duke of York were also cadets. The range of courses continued to expand; two important new groups of officers came with the arrival of the Special Duties Officers Pre-qualifying Course, St. George, in 1974 and the WRNS Officers' Training Course, Talbot in 1976. The training of female Naval Officers was integrated into that of their male



counterparts in 1990 and the Special Duties Officers' Greenwich course moved to Dartmouth in 1996. The College, as a major presence in the Plan area, an employer and significant contributor to the economic and social sustainability of Dartmouth is as relevant as ever. Future changes in Government policy in the way naval training and maritime defence is delivered must be mindful of what impact they will have on the Plan area.

5.11 Dartmouth Green Partnerships

Formerly known as Dartmouth in Bloom the Dartmouth Green Partnerships (DGP) is a registered charity (www.dartmouthgreenpartnerships.org.uk) and has been in existence since 1974. Over the years they have won many awards for horticultural excellence from the Royal Horticultural Society and South West in Bloom. The purposes of DGP are two-fold; firstly, to promote horticulture and floriculture for the benefit of the public generally and in particular those who live in or visit Dartmouth by the provision of floral displays, shrubs and landscapes in places visible to the public and through the conservation of the environment and community involvement. In addition, DGP sets out to advance the education of the public in ecological sustainability, conservation, recycling and biodiversity. Volunteers takes care of several sites in Dartmouth and with others are keen to preserve and enhance the town's green spaces as places for health and wellbeing as well as public enjoyment.

5.12 Dartmouth Together

Dartmouth Together (<u>www.dartmouthtogether.com</u>) is a voluntary sector partnership established in 2018, with support from local government and the NHS, that aims to improve the health and wellbeing of those living in the community. Dartmouth Together is aiming to help existing community groups, such as sports, education and arts societies reach more people and increase membership.

5.13 TQ6 Community Partnership (TCP)

TCP (https://www.c2connectingcommunities.co.uk/our-impact/tq6-community-partnership/) is a partnership set up in 2009 of local people and services who work together to address local issues and community concerns to improve life in Dartmouth, Townstal and the surrounding villages. TCP aim to create greater community cohesion through activities and creating opportunities for the community to do things for themselves. Dartmouth is a town of two halves with visible affluence and hidden poverty. An historic focus on the affluence of the town and the tourist economy has long taken priority over the real challenges and needs locally. Like many coastal communities, Dartmouth, particularly Townstal at the top of the hill, is suffering from the impact of austerity cut back to services, seasonal work and the increase of zero-hour contracts, reduction and automation of essential services, high levels of digital exclusion, rural isolation, infrequent and expensive public transport and its local hard-working population are underrepresented in local decision-making.

5.14 Dartmouth Rotary

The group raises over £10,000 per annum and awards around 60% of this to local groups in need; including food banks, providing computers, and other school equipment and funding trips and helping schools with reading buddies. They also support other charities such as Community Chest. The remaining funds go to international charities including Shelterbox,



Mercy Ships, End Polio Now and Disaster Relief. In normal times the group organises the Summer Fete, Beer festival and collections at Candlelit Dartmouth, at Christmas.

5.15 Friends of Dartmouth Community Orchard

The group was founded in November 2014 now has 194 members, it was set up to protect the Community Orchard and provide maintenance and improve facilities. The Friends have gained Community Asset status for the Orchard and have persuaded the Town Council to voluntarily register it for Village Green status. The Orchard now has improved all-weather paths, a shelter with a green roof, with around 140 trees with many varieties of Devon apples. The group organise an annual summer picnic and apple pressing in the autumn.

5.16 Dartmouth Community Chest

Dartmouth Community Chest (DCC) is a local charity that is completely run by volunteers. They collect used good quality furniture and white goods and redistribute it all to low income families and individuals. They rescue tons of perfectly good items every year from ending up in landfill. DCC runs a series of initiatives to help the community. They provide emergency food parcels and free hot lunches every Friday. Representatives from housing associations, CAB and other organisations attend these lunches regularly to provide help and advice. They are working to support local households who rely on minimum wage seasonal work as poor transport links limit the job options for many, in a town with the lowest level of car ownership in Devon. Their work has helped countless people in Dartmouth and attracted national recognition.

5.17 Dartmouth and Kingswear Society

The Society is a charity whose members seek to preserve and enhance the area of Dartmouth and its surrounding villages, the River Dart and the neighbouring coastline and countryside. Much of this area is part of the South Devon Area of Outstanding Natural Beauty and includes a number of Conservation Areas. Objectives include the preservation, protection, development and improvement of features of historic or public interest as well as the natural beauty of the district together with the maintenance of a viable local economy, all in keeping with its character, design and history. The Society endeavours to promote high standards of planning and building and to prevent damage in the area. Where issues arise which need action or initiatives to meet these objectives the Society will respond accordingly. The Society also seeks to provide a range of enjoyable activities and events for members each year including occasional talks, receptions and visits to local places of interest and non-members are welcome to join in where possible.

5.18 The Old Dartmothian's Association

The Association was formed in 1923 at the Royal Regatta, it's objects are: 'For the renewal of old friendships and acquaintances of Dartmothians who revisit the scene of their youth and who would be likely to visit the town at the Annual Royal Regatta'; also, to keep in touch and with current events in the town; to advance the welfare of the home town; care of the old folk of Dartmouth and deceased members' widows; maintain an interest in the educational welfare of the young and encourage Dartmouth sporting traditions. The Association makes regular donations to local charities, youth organisations and sporting clubs, disability clubs and hospitals. Members give their time in supporting St Petrox, St Saviours and St Clement



churches when needed and other town assets such as the fountain, the shelter on Coronation Park and replacing the Middleton Arch.

5.19 Dartmouth Museum

The town is well-served by a small but well-formed museum located in part of the iconic Butterwalk, a row of rich merchants' houses dating from 1640. The main themes of the Museum are the people and town of Dartmouth, and its naval and maritime connections, supported by displays and archives. The Museum attracts around 10,000 visitors a year on foot and handles an increasing demand worldwide for genealogical and academic research enquiries. Exhibits are regularly updated including a model as part of the Mayflower 400 celebrations. The Museum survives in difficult commercial conditions, largely by being entirely staffed by volunteers. Further details can be found at https://www.dartmouthmuseum.org

5.20 Flavel Arts Centre

The Arts Centre was opened in 2005, and now plays a vital role as a community hub, providing cinema and live theatre, meeting rooms, a branch of Devon Libraries, an exhibition space and a café, and is open 363 days a year. The centre is supported by a team of over 100 volunteers. It is the only venue to provide this range of facilities and activities in Dartmouth and the wider area. The Flavel has a varied programme of live events with performances by some well-known artists; the cinema has more than 400 screenings per year; 36 different groups meet regularly including pilates and yoga classes and the Flavel is home to the local U3A. The library has over 20,000 visits a year, and the café provides a regular meeting place for locals and visitors alike.

5.21 Dartmouth Caring

Dartmouth Caring is a registered charity, established for over 30 years. In 2018 we were awarded the Queen's Award for Voluntary Service in recognition of the work we have been doing and continue to undertake. Our aims are simple, to support those in need. Each year we support over 750 people (10% of the local population) across Dartmouth and the surrounding villages. Much of our work is funded through local fundraising and small grants. We work from our base by the GP practice using staff and a team of over 120 volunteers to deliver our services. Our aim is to enable people to live happy and vibrant lives, connecting those who are isolated to others and improving health and well-being within our community. We provide a range of 20+ services.

5.22 The Food Bank

This food bank has been operating since 2012 is open every Wednesday morning 11 AM to 1 PM at Ivy Lane Dartmouth. We provide bags of ambient food to anyone in need and welcome referrals from local agencies. Food parcels are available at Dartmouth Caring and the Guildhall for collection when we are closed. We deliver to those who cannot collect in person.

5.23 The Flavel or Dartmouth pantry

In Dartmouth there is often unseen food and fuel poverty, partly due to the seasonal nature of the jobs in the hospitality sector. To help address this need, which has been even more marked through the 2020/21 covid pandemic, Flavel Church operates a pantry where fresh food, bread and other essentials can be obtained free of charge by whoever needs it. The project is supported by local businesses and charities in the town. The pantry is available



Regularly during the week and whenever the Church's Flavour Coffee Lounge is open. The lounge_is open to people of all faiths and none, and it provides a safe haven where individuals and groups can meet; to chat; to knit; to relax; to meditate; or to pray.

5.24. Dartmouth Visitor Centre

The centre is situated in the heart of the town in the Mayor's Avenue car park. It provides a welcoming face to visitors providing information about local events, attractions, travel arrangements and accommodation advice. The team of staff and volunteers have excellent local knowledge and help plan visits and days out. It is open 7 days a week. At the centre you will also find the oldest working model of the first atmospheric steam engine; invented in Dartmouth by local man Thomas Newcomen c 1712. This engine was used by the Coventry Canal Company for pumping water into the canal at Hawkesbury Junction, Warwickshire and was brought back to its birthplace in 1963 by The Newcomen Society.



6. Proposed policies for the Plan

6.1 Green Environment

6.1.1 Background

The NPPF states that "Planning policies and decisions should contribute to and enhance the natural and local environment" by "protecting and enhancing valued landscapes". This is supported in the JLP in DEV25 which confirms that nationally designated landscapes such as the South Devon AONB should be protected from inappropriate development and activity.



Map 5 South Devon Heritage Coast Policy Area (JLP Dev 24) shaded blue





Map 6 Undeveloped Coast Policy Area (JLP Dev 24) shaded purple

Policy DNP GE1 Impact on the South Devon Area of Outstanding Natural Beauty (AONB) Undeveloped Coast and Heritage Coast

In addition to National and Development Plan policies and guidance controlling development in and within the setting of the South Devon AONB, Undeveloped Coast and Heritage Coast, development within the designated landscapes must demonstrate, where appropriate due to the size and scale of the development the following; -

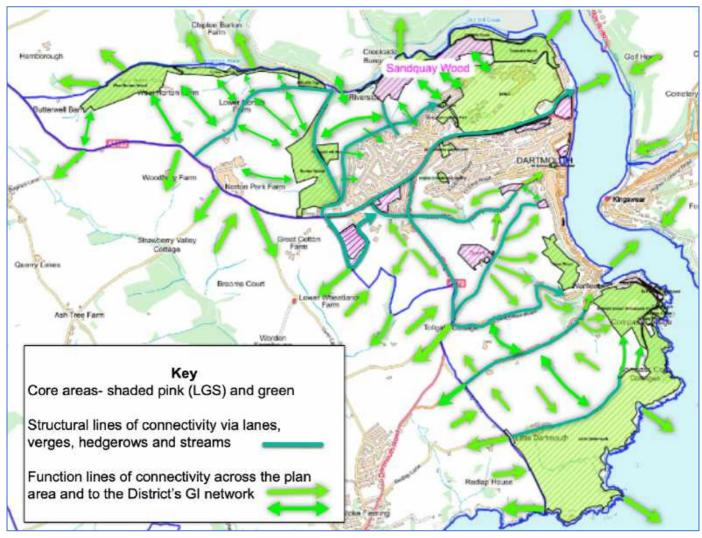
- a) how it maintains and enhances the intrinsic Landscape Character Areas and Types (LCT) of the landscapes affected as set out in the latest Landscape Character Assessment for the South Hams;
- b) why it cannot be accommodated reasonably outside the Heritage Coast and Undeveloped Coast designation;
- c) How the natural assets and constraints of a development site including existing trees, historic boundary features, walls, hedges, banks and ditches have been assessed. Substantial harm to or loss of irreplaceable habitats (such as ancient woodland and ancient and veteran trees) will be refused unless there are wholly exceptional reasons and a suitable compensation strategy exists;
- d) how opportunities for improving public access to and the enjoyment of the coast have been included.

All mapping in this document has been sourced from Parish Online. © Crown copyright and database right all rights reserved 100022628 2020© Contains Ordnance Survey data Crown Copyright and database right 2020



6.1.2 Safeguarding biodiversity and Green Matrix through the plan area

Planning policy at all levels must aim at enhancing biodiversity, seek to protect the core areas of the green matrix, the network of routes that connect them, and the species present in them. The policy below seeks to at a local level ensure legal requirements are met, and that specific development plans prevent or mitigate the loss of biodiversity.



Map 7 The Green Matrix of Dartmouth Parish

The Green Matrix links habitats and the wildlife they support. They provide a vital role in allowing all kinds and sizes of wildlife, from mammals to invertebrates, to move safely between home patches which otherwise would be isolated. They promote healthy and resilient biodiversity of plants and animals and help prevent genetic inbreeding and local extinctions. Typical components may be lanes, the banks of watercourses, unsprayed field margins, hedges and strips of woodland. Their essential feature is connectivity, with different types of corridor linking to provide larger and more valuable wildlife resource. Designation should alert Planning Authorities of the need to preserve this connectivity by avoiding development which will, for example, remove sections of hedgerows or clearance of

All mapping in this document has been sourced from Parish Online. © Crown copyright and database right all rights reserved 100022628 2020© Contains Ordnance Survey data Crown Copyright and database right 2020



woodland. The protection of existing, and creation of new green corridors is a prime objective of the South Hams Infrastructure Framework 2015.

Policy DNP GE2 Safeguarding the biodiversity and Green Infrastructure throughout the Parish

Where appropriate due to the size and scale development proposals should; -

a) Include a Green Infrastructure plan to show how the development can improve greenspaces and corridors for people and nature, in the context of the parish and where possible connecting to the green matrix of the plan area and the broader green infrastructure of South Devon. The individual components of the green matrix illustrated in Map 7, Appendix E1 and wildlife resources included in Appendix E2 should be protected. Opportunities should be sought to improve accessibility, enhance and extend this matrix. The presence and importance of the Greater Horseshoe Bat sustenance zone of the South Hams SAC in the Plan area should be recognised.

b) Include a biodiversity action plan which includes details of how the development will achieve a net gain in biodiversity in compliance with national policy requirements.

c) Retain on site natural features such as Devon banks, stone walls, steps, hedgerows, protecting existing mature trees beyond those protected within a Tree Preservation Order or the Conservation Area.

d) Where possible replace any alien and foreign species of trees considered invasive or harmful with indigenous species.

e) Promote where reasonable opportunities for improving access to heritage assets and green space through new walking routes.

f) An increase in paved areas resulting in loss of habitats and increased flood risk is generally not supported.

6.1.3 Community aspiration; to protect and create net gains in biodiversity

This plan supports DTC in actively encouraging local landowners to participate in DEFRA's Higher Level Stewardship scheme (and its post-Brexit equivalent) to enhance biodiversity on agricultural land within the parish or otherwise to adopt practices that achieve the same aims. In addition, the plan supports DTC drawing up management plans for the sites of wildlife interest that it owns; each plan to incorporate measures for protecting and enhancing biodiversity. Dartmouth based groups and individuals are encouraged to work with conservation bodies and contribute to monitoring schemes in order to develop a richer picture of the biodiversity within the parish.



6.1.4 Local Green Space

NPPF para 99 allows the designation of land as Local Green Space through Neighbourhood Plans, allowing communities to identify and protect green areas of particular importance to them. Para 100 establishes the criteria for such designation of a green space;-

- In reasonably close proximity to the community, it serves;
- Demonstrably special to a local community and holds a particular local significance, for example because of its beauty, historic significance, recreational value (including as a playing field), tranquillity or richness of its wildlife; and
- Local in character and is not an extensive tract of land.

Consultation with the local community regarding the audit of open spaces and nomination of those suitable for Local Green Space designation was undertaken at public meetings, notification of Landowners by phone and email, meetings of the Green Environment Topic Group, through publicity on the website, through newsletters and the development of a team of "Local Champions." Landowners were consulted for all of the nominated sites. The sites nominated for Local Green Space designation are shown in Map 8 and in Table 3 included in the appendices which summarises the evaluation of these sites.

Policy DNP GE3 Local Green Spaces

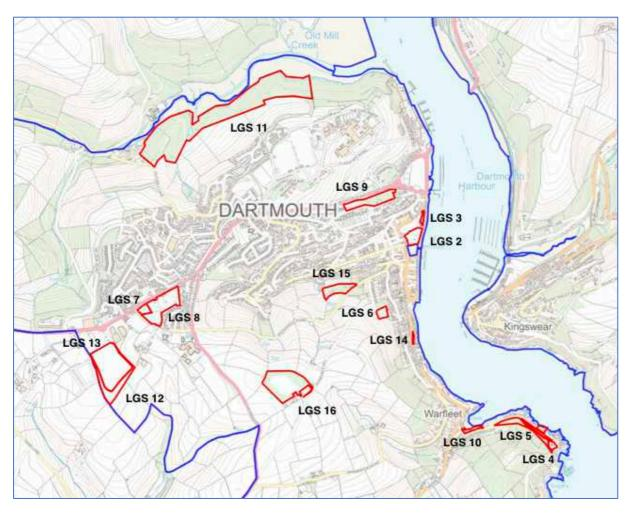
The following areas illustrated in Map 8, 8a and detailed in Green Space, Environment and Community Table 3 <u>https://dartmouthplan.org/wp-content/uploads/2021/12/green-spaces-table-3.pdf are designated as Local Green Spaces:</u>

- LGS1 Not used
- LGS2 Royal Avenue Gardens
- LGS3 Community Greenhouse and adjacent gardens
- LGS4 Green spaces and shelter beside Dartmouth Castle Wall (excluding Hawley's Fortalice wall)
- LGS5 Castle Estate
- LGS6 Jawbones Allotments
- LGS7 Milton Lane Allotments
- LGS8 Longcross cemetery
- LGS9 Community Orchard
- LGS10 Warfleet Creek, Lime Kilns, Quay and Slip.
- LGS11 Sandquay wood
- LGS12 Norton Wood
- LGS13 Norton Field
- LGS14 Manor Gardens and viewing platform
- LGS15 Crosby Meadow
- LGS16 Jawbones Beacon Park

Inappropriate development will not be supported except in very special circumstances.

All mapping in this document has been sourced from Parish Online. © Crown copyright and database right all rights reserved 100022628 2020© Contains Ordnance Survey data Crown Copyright and database right 2020





Map 8 Local Green Space designations lined in red, parish boundary in blue

6.1.5 Allotments

There are 0.7ha of allotments in Dartmouth, divided between 2 sites, this is adequate for the present population but is slightly below the target for Devon established by the English Allotments Survey in 1987 (0.15 ha/1000 population) and adopted in the JLP policy DEV5. One site Milton Lane is on flat ground and owned and operated by DTC, the other on the steep slope of Jawbones Hill, owned by the Dartmouth Trust and operated by the Jawbones Allotment Society. Both sites are judged to be adequate by the occupants with provision for storage and accessible water and are fully occupied with a waiting list for vacant plots. The Milton Lane site has car parking. It is important that both sites are retained for this purpose and that provision is monitored as the Cotton Farm development becomes populated. The need for further provision should be monitored in line with demand from increased waiting lists and the needs of new residents.



Policy DNP GE4 Allotments

The allotments at Milton Lane and Jawbones will be retained. The importance of Milton Lane and Jawbones allotments as assets to the community, and local food production is recognised by their designation in this plan as Local Green Spaces. The re-purposing or encroachment on these existing sites will not be supported.

Development that includes provision for community allotments will be supported.

6.1.6 The Dart Estuary

Dartmouth has an intimate relationship with the river from which it takes its name. This relationship requires pro-active management through the Dart Harbour Authority, The South Devon AONB, District, Parish and Town Councils. The AONB Estuaries Management Plan for the Dart Estuary and the Dart Harbour Strategic Plan in force at the time should be material considerations in determining any future planning applications where it is relevant to the planning proposal. Regard is given to the objectives of the Water Framework Directive (https://environment.data.gov.uk/catchment-planning/ManagementCatchment/3081)

the River Dart is Moderate Ecological Status in this location. New development must not cause deterioration from the present status and opportunities to achieve a good status should be sought. This would have benefits for the environment, as well as the community and attracting economic investment.

Policy DNP GE5 Maintaining the character and the environmental quality of the river The natural characteristics of the Dart estuary should be retained in any development along the waterside. For any future waterside development consideration should be given to respect the following criteria; -

a) All existing wooded areas visible from the river, particularly those running to the water's edge and/or where they start at the visible natural ridge line should be retained;
 b) Any adverse impact on the health and quality of the river from development must be mitigated against; this includes impact from noise, pollution, such as sewage and litter;
 c) There should be an overall positive impact on the wildlife designations along the river edge as indicated in the Green Matrix strategy (Map7) and the Wildlife Resource Map for the Plan Area (Appendix E2) Designations that must be safeguarded include; Special Areas of Conservation, County Wildlife Sites, Strategic Nature Areas and Other Sites of Wildlife Interest.

6.1.7 Locally Important Views (LIV)

There are many impressive, iconic, and locally distinctive views within the parish. Those selected after consultation with our community are listed in the following policy. The views support the setting of the town within the South Devon AONB and should inform future development. The LIVs are listed in Appendix F and their arc of view illustrated in Maps 9a and 9b, they fall into 3 categories:



- Natural and sequential approaches to Dartmouth; these represent green highways variously consisting of Devon banks, historic walls, and hedgerows with assorted shrubs and trees that are important for their visual qualities, imbue a sense of tranquillity and provide important habitats for biodiversity.
- Views from the town; to the sea and river, the network and matrix of green spaces, woodland and agricultural land which create the varied landscape and seascape character types and provide the setting for Dartmouth.
- Views into the new and old parts of the town emphasising the setting of the built environment.

Policy DNP GE6 Locally Important Views

Development within the foreground or middle ground of the views shown in Maps 9a and b , and Appendix F <u>https://dartmouthplan.org/wp-content/uploads/2022/01/Appendix-F-1.pdf</u> should not harm and should, where possible, contribute positively to the existing composition of natural and built elements. Development should not be overly intrusive, unsightly or prominent to the detriment of the view as a whole, or to the landmarks within the view. The views are:

V1 Road to Coastguard Cottages V2 Week Hill Road V3 Warfleet Creek V4 Swannaton Road V5 Jawbones Hill V6 Waterpool Road V7 College Way (upper) V8 College Way (lower) V9 Old Mill Lane V10 Castles and Gallants Bower from Jawbones allotments V11 Gallants Bower from Bayards Cove V12 Dyers Wood from the South Embankment V13 Dyers Hill from the Boatfloat V14 Jubilee Beacon from town V15 Dartmouth Academy and ridgeline from town V16 BRNC from the Community Orchard V17 Mill Creek V18 Town view from the top of Warfleet Road V19 Town view from Jawbones allotments V20 Park and Ride wooded strip looking north V21 Town and BRNC from Beacon Hill V22 Academy and Townstal from Jawbones Beacon Park V23 Townstal Hill Wood down to Mill Creek V24 Coronation Park and River Dart from the orchard V25 Top of slipway, North Embankment V26 Coronation Park V27 Ridge Hill

All mapping in this document has been sourced from Parish Online. © Crown copyright and database right all rights reserved 100022628 2020© Contains Ordnance Survey data Crown Copyright and database right 2020



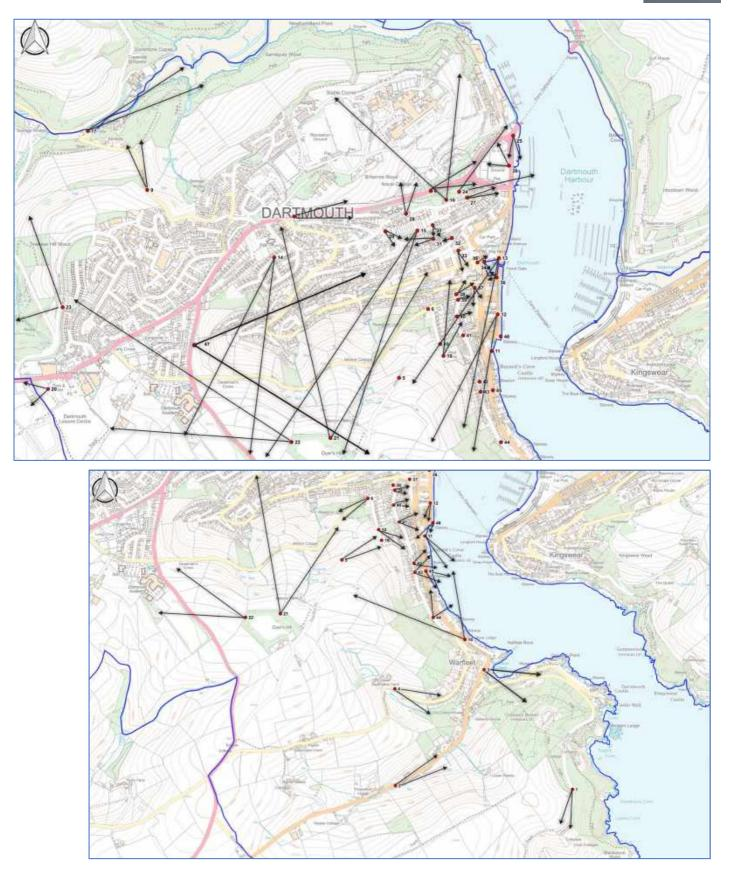
V28 Mount Boone V29 Keep Lane V30 Mount Boone Hill V31 Clarence Hill V32 Brown's Hill V33 Foss Street V34 The Quay V35 Duke Street V36 Spithead V37 Smith Street V38 Crowthers Hill V39 Above Town (1), down Horn Hill V40 Above Town (2) towards the Dart V41 Above Town (3) overlooking Chapel Lane V42 Above Town (4) overlooking the Dart and Kingsweir V43 Above Town (5) overlooking the Dart and Kingsweir V44 Above Town (6) overlooking the Dart and the town V45 Newcomen Road/ Manor Gardens V46 Coles Court / South Embankment V47 Yorke Road



Photographs of Locally Important Views; a full set of views and their justification are included in Appendix F

All mapping in this document has been sourced from Parish Online. © Crown copyright and database right all rights reserved 100022628 2020©Contains Ordnance Survey data Crown Copyright and database right 2020





Maps 9a and 9b Locally Important Views

All mapping in this document has been sourced from Parish Online. © Crown copyright and database right all rights reserved 100022628 2020©Contains Ordnance Survey data Crown Copyright and database right 2020



6.1.8 Mitigation against climate change and achieving net-zero carbon emissions

Concerned individuals, families and businesses are already making choices to reduce their carbon footprints; for instance, buying electric vehicles, installing renewable energy heating systems and better insulation, choosing green energy tariffs, recycling, reducing car journeys. Sustainable tourism is becoming increasingly popular; for example, adopting measures like solar or electric powered ferries and tour boats, hydrogen-powered buses. (see Appendix G, section 2). In order to meet the Intergovernmental Panel on Climate Change target of reducing carbon emissions by 45% by 2030 and SHDC's declaration of a climate change and biodiversity emergency on 25th July 2019 and setting a target of net-zero emissions by 2050, this plan supports the adoption of a variety of measures. (Also see Appendix G, section 1b).

Policy DNP GE7 Actions to mitigate against climate change and carbon reduction

This Plan supports the objectives contained in the Devon Climate Change Strategy (September 2018). Development proposals should, (where appropriate to the size and scale of development); -

- a) Assess and monitor the carbon footprint of the development, its impact on the local community, infrastructure and economy including tourism, employment, transport, farming. Proposals should assess its own operations to enable it to reduce carbon in the development and future operation.
- b) Make the town and employment activities more innovative, environmentally friendly and responsible, carbon neutral and sustainable. This applies to all businesses in the Plan area but in particular the most prevalent sectors such as tourist accommodation, river activities, ferry companies, the marina, hospitality, and seasonal events.
- c) Include composting and recycling facilities or access to a local community composting facility providing suitable management procedures are in place.

6.1.9 Trees and hedgerows perform a number of important roles in supporting biodiversity, providing attractive shade/shelter and generally improving health and amenity. Trees will also help the plan area adapt to the effects of Climate Change. New development should include the provision of suitable tree planting where appropriate.

Policy DNP GE8 Promotion of tree planting

Development proposals should achieve an increase in biodiversity in accordance with national policy and carbon capture through additional tree and other planting and appropriate land management.

Development resulting in the loss or deterioration of irreplaceable habitats (such as ancient woodland and ancient or veteran trees) will be refused, unless there are wholly exceptional

All mapping in this document has been sourced from Parish Online. © Crown copyright and database right all rights reserved 100022628 2020© Contains Ordnance Survey data Crown Copyright and database right 2020



reasons and a suitable compensation strategy exists. Proposals should be accompanied by evidence that establishes the health and longevity of any affected trees.

New tree planting should use only native and locally appropriate species and must not conflict with and should complement wildflower rich grasslands.

Community based initiatives to plant trees and enhance biodiversity, wildlife habitats and corridors within the plan area will be supported where appropriate.

6.1.10 This Plan supports JLP policy DEV35 (Renewable and low carbon energy). Through the consultation process the community have expressed interest in supporting more renewable energy generation in the parish. Not all technologies are appropriate for this sensitive landscape; there is potential for biomass, hydro-electric and small scale roof mounted solar. Solar farms or wind turbines are not considered suitable for the parish.

Policy DNP GE9, Encouraging renewable energy

Where planning permission is required proposals for small scale renewable energy generation will be supported this includes; -

- Biomass; where material is sourced from the coppicing local woodland and hedgerows;
- Hydro power generation from local watercourses;
- Technologies making use of the River Dart;
- Small scale solar power when roof mounted on domestic, employment and agricultural buildings;
- Ground source and air source heat pumps;
- Community heating and combined heat and power.

Wind turbines and large-scale ground mounted solar power are not considered appropriate methods of generation within the parish.

Where appropriate proposals should demonstrate that they will not affect the integrity of the Statutory and Non-Statutory wildlife sites within the parish and will have no detrimental impacts on South Devon AONB. Where necessary proposals must be supported by protected species surveys and the identification of any necessary mitigation measures.

For the purposes of this policy small scale is defined as less than 50Kwp.



6.1.11 Community aspiration; to mitigate against Climate change:

The plan supports the introduction of carbon reduction measures within DTC and harbour operations:

- Consider facilitating a salary sacrifice scheme for electric cars, getting an electric car pool and changing the vehicle fleet to electric. (See Appendix G, section1c);
- Install renewable energy systems in its buildings to reduce energy use and improve efficiency;
- Buy fewer consumables and reduce waste (e.g. plastics especially for single use).
- Ensure that clear, visible signs are installed and maintained at ferry queues to prevent idling vehicle engines;
- Introduce greener low carbon ferries;
- Ensure that existing ferries do not where possible idle when stationary;
- Adopt a communications policy to encourage a local movement for behaviour change;
- support a local awareness campaign to keep local residents, businesses and visitors up to date with current recommendations and legislation issued by national and local government and environmental organisations (Appendix G, section 4).

Local businesses are encouraged to contribute to a 'Green Recovery Plan', putting sustainable initiatives at the heart of economic recovery from the Coronavirus Covid 19 pandemic. This plan encourages the adaption of existing businesses and the welcoming of new businesses to achieve this. For example, existing or new businesses could adapt to retrofitting domestic and marine powering systems with clean energy. (Appendix G, section 1a)

6.1.12 Light Pollution: new development that increases the level of artificial light is a factor that threatens the survival of protected and threatened local wildlife and adversely affects human health. South Devon AONB Management Plan Policy Lan P4(Tranquility) and Lan P5 (Skylines and visual intrusion) seek to reduce the impact of external lighting and nighttime scenic intrusion. When outside lighting is used on private and public premises, including floodlighting, encouragement will be given to ensure that it is neighbourly in its use. All external lighting should be deflected downwards rather than outwards or upwards and should when possible be switched off after midnight; any movement-sensors should be regulated to reduce illumination periods to a minimum.



Policy DNP GE10 Prevention of light pollution

To protect the dark sky environment of the Parish development proposals should follow the guidance of the Institute of Lighting Professionals and in particular on the impact of bats on lighting schemes (guidance note 8, Bats and Artificial Lighting)⁶ The following will not be supported; -

a) The use of a high proportion of glass in walls and roofs without consideration of the impact on the environment when internally lit.

b) Security lighting, outside lighting, and floodlighting that is not designed to minimize their impact on the night sky with lighting deflected downwards and switched off after midnight.

6.1.13 Flood Prevention

Dartmouth is at risk of flooding by fluvial, tidal and wave action. The Environment Agency (EA) completed a tidal flood risk modelling update for Dartmouth in 2017. The study assessed the flood risk in Dartmouth for a range of events and has used the results to update the tidal procedures for Dartmouth. The model results show that there are areas of the town susceptible to regular flooding. These areas include the Lower Ferry Slipway, the North and South Embankment, Coronation Park, Bayard's Cove and Dart Marina (Appendix G, Section 4A) This modelling helps the community better understand the risks helps DTC work with partners such as the EA, and SHDC to identify works that can be done to mitigate the impact of these risks.

Policy DNP GE11 Prevention of Flooding

Development within flood risk areas must be avoided unless no alternative sites are available.

Where there is no alternative to developing within a flood risk area, new development must be designed to be safe from flooding, not increase flood risk elsewhere and, where possible, reduce flood risk overall. Proposals should address the latest national guidance on meeting the challenge of climate change through flooding and coastal change. Where necessary proposals must demonstrate that the impact on the existing foul and surface water system has been assessed and includes details of on-site mitigation if required.

Any proposals in the proximity of the Environment Agency flood risk areas illustrated in map 10, and subsequent revisions to the Flood Map, and highlighted in their flood risk modeling should have due regard to historic flooding incidents and the reports of these prepared on behalf of Dartmouth Town Council, included as Appendix O.

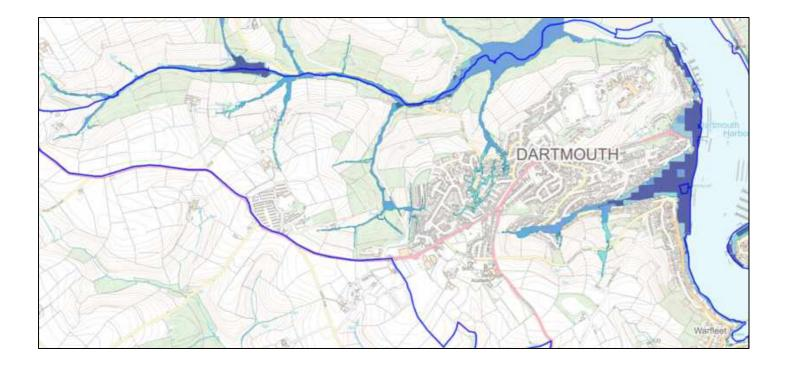
⁶ <u>https://theilp.org.uk/resources/#professional-lighting-guides</u>

All mapping in this document has been sourced from Parish Online. © Crown copyright and database right all rights reserved 100022628 2020© Contains Ordnance Survey data Crown Copyright and database right 2020



There should be no adverse impact on local streams, leats, flood channels and neighbouring properties.

The design of any flood defences should be carried out in consultation with the community and appropriate to the historic and natural settings of the plan area. Materials used should be in accordance with the policies of this plan and the planning guidance of the South Devon AONB.



Map 10 Flood Risk areas for Dartmouth Zone 2 light blue, Zone 3 dark blue



6.1.14 Settlement Boundary and avoidance of coalescence

Dartmouth is one settlement, however at the western edge of the Parish the developed area is close to the Parish boundary and risks coalescence with adjacent settlements and hamlets. This plan considers that green infrastructure around the settlement is important to the open character of the town, maintaining a high environmental quality and achieving the green matrix referred to in Policy DNP GE2. To safeguard these features and prevent coalescence a settlement boundary and avoidance of coalescence policy is included in this Plan. The settlement boundary proposed restricts development in the open countryside, will be used to ensure that development proposals do not individually or cumulatively result in the coalescence and the loss of the separate identity of Dartmouth. The principles applied to determine a settlement boundary to inform the JLP (TTV Topic Paper March 2017) were used to help define the boundary. For proposed development sites located outside the settlement boundary), DNP EC6 (Employment Uses in the Countryside), the criteria of JLP Policies TTV 27 (Meeting local housing needs in rural areas) and TTV26 (Development in the Countryside) will also apply.

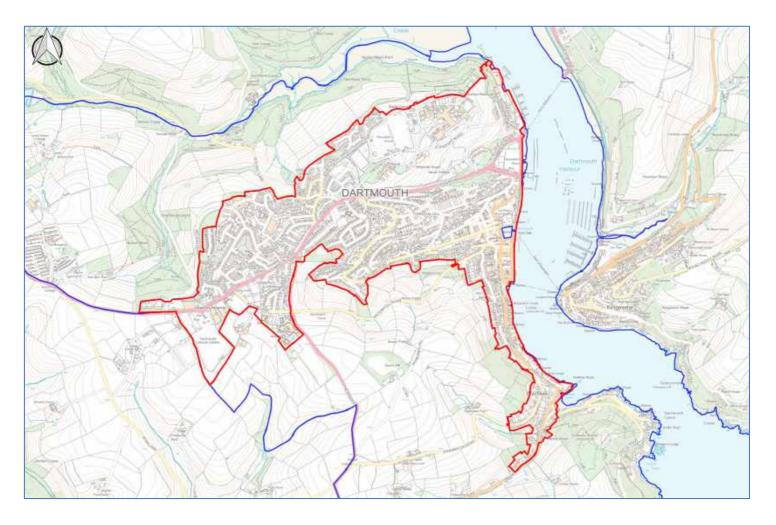
Policy DNP GE12. Settlement Boundary and the avoidance of coalescence

A settlement boundary for Dartmouth is designated in this Plan and illustrated in Map 11. Development inside the settlement boundary is acceptable in principle subject to National Policy and Guidance and the Development Plan.

Development proposals outside the settlement boundary will be treated as development in the open countryside.

To protect the character and appearance of Dartmouth, development which erodes the visual separation of the settlement will not be supported.





Map 11 Settlement Boundary for Dartmouth lined in red, existing parish boundary lined blue . For a more detailed map refer to Appendix Map 11



6.2 Economy, jobs and training

6.2.1 Background

This plan acknowledges the key economic benefits provided by tourism, the Britannia Royal Naval College (BRNC) and related marine industries and seeks to support expansion and add value to these activities. The Plan also supports the careful expansion of the existing employment sites to maximise good job opportunities. The Plan promotes Dartmouth's marine, digital, design and marketing industries, and to have the best broadband links to compensate for its relatively isolated geographic location. The positive impact of seasonal activities such as festivals, events and visiting cruise ships are recognized in the Plan. The economic strategy of this plan sets out to exploit the town's key assets of river location, tourism venues and distinctive character to position Dartmouth as a unique and sustainable place to live, work, visit and learn in.

6.2.2 This Plan supports and expands on the employment policies of the adopted Development Plan including:-

Dev 14: Maintaining a flexible mix of employment sites

- Dev 15: Supporting the Rural Economy;
- Dev 18: Protecting local shops and services
- Dev 19: Provision of local employment and skills

6.2.3 Bringing further vitality and greater viability to the town centre is supported by this plan together with diversifying the retail offer and adding value to the current retail activities. The plan must have regard not only to the daytime economy, but also to the nighttime economy, which are essential components in supporting the town centre and tourism industry and providing high quality jobs in hospitality and catering.

6.2.4 Tourism is and will remain a fundamental part of the local economy. However, increasing competition from elsewhere as well as the seasonal nature of tourism, means the plan must seek ways to enhance the value of its tourism offer throughout the year. The Dartmouth Visitor Centre provides a vital role in the town's tourism infrastructure, delivering helpful and knowledgeable face to face representation of the town's facilities and attractions. Tourism accommodation in Dartmouth comprises a mixture of family run hotels and guesthouses, self-catering accommodation including Airbnb's and a limited number of exclusive residential seafront and harbour-side apartments near the Dart Marina and within Lower Town. Appropriate support needs to be given to these as long as they do not operate to the detriment to their local neighbours and the wider community. Additional tourism development would not only contribute to the economy but may also offer excellent opportunities to re-use and protect older buildings, improve the public realm and increase employment. Dartmouth's tourism infrastructure should be enhanced to take into account modern visitor expectations and that the full potential of the town's cultural, environmental and social assets is realised. This plan supports the re-use of redundant buildings which may lend themselves well to adaptation and modernisation for tourism uses. The conversion and change of use of former hotel premises to secondary residential uses has been a major concern to the area and is not supported.

All mapping in this document has been sourced from Parish Online. © Crown copyright and database right all rights reserved 100022628 2020© Contains Ordnance Survey data Crown Copyright and database right 2020



Policy DNP EC1 Tourism related employment and retention of hotels

The change of use or redevelopment of a hotel and associated hospitality services to nonhotel use will generally not be supported. Such a change will only be supported provided that;-

a) The proposed use would be compatible with the existing building and its surroundings and setting within the Dartmouth Conservation Area and South Devon AONB;

b) No loss of hotel accommodation in the Parish or detriment to local employment will result;

c) Demand for the hotel accommodation no longer exists. Where the loss of a hotel or tourism related site is justified as no longer viable the applicant must demonstrate through an independent assessment that the vacant unit has been actively marketed and offered at a reasonable sale price (comparable with valuations achieved elsewhere in the District) for a minimum period of 1 year.

Development may include; -

d) Change of use to residential care or extra care which supports the Plan objectives to both provide employment and specialist affordable housing for the elderly.

6.2.5 Tourism is recognised in the HotSW LEP Strategic Economic Plan (SEP) 2014 to 2030 and the Development Plan as one of the highest economic drivers and core traditional sectors in the area. The SEP also recognises the challenge to extend the season and develop all year round tourism employment. The policy below sets out to encourage more innovation and diversification in the sector.

Policy DNP EC2 Promotion of innovative tourism businesses

This plan supports development that includes new, innovative and sustainable tourism related uses. Activities include but are not limited to; -

- a) Green, low carbon and sustainable tourism
- b) River and water based leisure activity;
- c) The research and development of technologies that support the marine leisure industry;
- d) Activities that link to the SW Coastal Path and cycle routes;
- e) Cycle and electric cycle hire supporting sustainable tourism and transport.

The proposed uses should be compatible with their surroundings and setting within the town, river, countryside and conserve and enhance the South Devon AONB.



6.2.6 Some employment locations in Townstal and on the periphery of the NP area suffer from poor environment / access with mixed quality buildings and environment and awkward layout, which tend not to attract inward investment and potentially restrict development and expansion and can cause negative customer impressions that can restrict competitiveness. There is a need to encourage and enable upgrading, intensification and enhancement of existing employment sites with poor environments / access. The lack of adequate storage on existing sites has also been identified as an issue in the local business survey (see Appendix K2).

6.2.7 The Business Survey undertaken for this Plan (see Appendix K2) identified a wish to see additional rental premises or that current premises can be more readily adapted for modern office based activity. There may be opportunities for development of existing buildings to achieve this whilst maintaining and enhancing the heritage and townscape value of the area. Office development in high quality accommodation adjacent to the main road network is more likely to be sustainable, providing occupants with easy access to a range of services and to public transport links. Providing new employment opportunities in the Townstal area would help to sustain retail and service businesses located there and provide quality employment opportunities.

Policy DNP EC3 Additional employment land and safeguarding of existing employment uses.

a) The change of use of existing employment sites will only be supported in exceptional circumstances and in accordance with the provisions of Policy DEV14 of the JLP.

b) Upgrading, intensification and enhancement of existing employment sites with poor environments and access is supported and in order for improvements to be considered on a comprehensive basis the development of a brief and masterplan should be prepared, in consultation with the Town Council. Proposals should reflect and respond to the agreed brief.

A model brief is included in the Appendix P1 for information.

c) Provision of additional storage space on existing sites will be supported.

6.2.8 The existing business space in the town should be supported and retained in order to maintain and encourage Dartmouth's local economy and ensure that people will have good opportunities for and access to high quality seasonal and permanent local employment. The loss of shops, restaurants and cafés to other uses particularly in the Primary Shopping Area for Dartmouth included in the JLP Supplementary Planning Document (2020) and the secondary area further South and illustrated in map 12 should be resisted due to their contribution to the local economy and community. Vacant space above shops in the town centre should be identified for commercial, business or residential use. The town has a relatively low vacancy rate shop premises in the town centre but not all property is of a size or quality to address some of the 'community' needs should someone wish to provide those All mapping in this document has been sourced from Parish Online. © Crown copyright and database right all rights reserved 100022628



services. A flexible approach should be adopted permitting appropriate properties to be subdivided to be converted into smaller retail units or start up units or small retail and exhibition space, if it can be shown that that is in line with market needs.

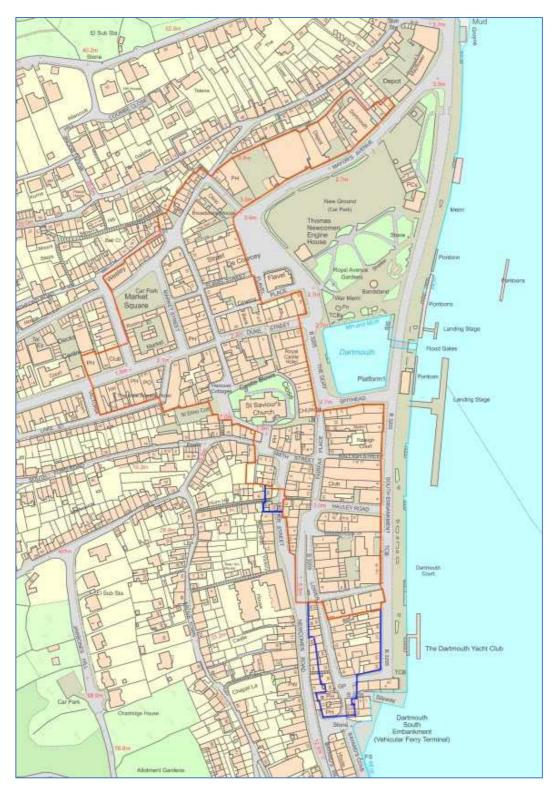
Policy DNP EC4 Support for the primary and secondary shopping area of Dartmouth

To protect the economic viability of the primary and secondary Shopping Areas illustrated in Map 12 proposals for business and retail uses (Use Class E) including restaurants and cafes will be supported. Where planning permission is required the change of use from Class E will not be supported other than where the existing use is no longer viable the applicant can demonstrate through an independent assessment that the vacant unit has been actively marketed and offered at a reasonable sale price (comparable with valuations achieved elsewhere in the District) for a minimum period of 1 year.

Subdivision of existing retail and business units will generally be supported.

At upper levels of the Primary and Secondary Shopping Area this plan supports development of flats over shops in vacant or under-used accommodation. Adequate parking must be provided in accordance with Plan Policy DNP ST2. Ancillary uses will be permitted providing they do not undermine the shopping and historic characteristics of the Conservation Area and the Primary Shopping Area. The amenity of existing uses should not be compromised with new development through noise, smells and congestion on pavements.





Map 12 Primary shopping area for Dartmouth JLP SPD 2020 (Appendix 4) lined in red with the secondary area identified by the community lined in blue.

All mapping in this document has been sourced from Parish Online. © Crown copyright and database right all rights reserved 100022628 2020© Contains Ordnance Survey data Crown Copyright and database right 2020



6.2.9 This plan supports business start-ups, the effect of the Covid pandemic may increase the demand to set up new businesses or relocate either in premises or working from home. Start-up businesses will require access to workspace on flexible, 'easy-in, easy-out' terms. The analysis in Appendix K2 indicates that Dartmouth can attract a reasonably well-qualified workforce. It is therefore important for the viability of the town to ensure that employment land and vacant / potential underused premises are retained and used to meet local needs for a provision of a range of types and sizes, including start- ups and micro businesses. This will also encourage younger people of working age to remain in the area rather than seeking work in the surrounding area or further afield.

Policy DNP EC5 Business start-ups and mixed use employment including living over the shop, and live work.

This plan supports the development of business start-up units within new and existing employment areas through the development of Brownfield sites and the upgrading of existing sites and the combination of employment and living accommodation, providing;-

- a) The development is in keeping with the scale of the surrounding residential area and other businesses;
- b) The new use will not have any detrimental impact on local residential amenities;
- c) Significant amounts of traffic and a need for parking will not be generated that cannot be adequately catered for by the existing infrastructure locally;
- d) The proposal will not have a harmful visual impact on the town or the adjacent open countryside.

6.2.10 For new employment uses to be successful it is important to be able to demonstrate the existence of a viable jobs market to encourage people who have left the area for further education and training to return. The HotSW LEP Strategic Economic Plan (SEP) 2014 to 2030 makes clear that broadening the employment base to support the bedrock sectors and diversification into further 'transformational' sectors has the potential to bring in some higher value employment opportunities to the plan area. To further opportunities in existing and emerging employment sectors this plan supports developing training links with Higher Education (HE) e.g. University of Plymouth or Further Education (FE) providers e.g. South Devon College.

6.2.11 There is a move towards pursuance of artisan skills with many individuals seeking a more sustainable approach to their work and to work closer to and with their customers. Whilst it may not immediately create many jobs, it is in tune with the desire of many people to relocate from urban areas and establish a more sustainable lifestyle. There is a critical marine based area on Old Mill Creek comprising high value boat building and repairing businesses This plan supports the development of local and rural skills to maintain them for future generations and the existing heritage and traditional skill based enterprises, notably in the marine sector, to develop skill training programmes and work to secure local employment opportunities.



Policy DNP EC6 Employment uses in the countryside

The conversion of redundant agricultural buildings, their expansion or development of new buildings for small-scale employment uses will be supported in principle within the countryside provided that; -

a) The scale of employment use is appropriate to the accessibility of the site by public transport, cycling and standard of local highways;

b) Proposals respect the character and qualities of the landscape and environment as outlined in Policy DNP GE1 and include effective mitigation measures to avoid adverse effects or minimise them to acceptable levels.

6.2.11 The loss of traditional and rural construction skills is a concern to the community. The plan supports working with local and national bodies to make sure these valuable traditional skills are not lost. The hospitality, rural construction and marine industries are evolving employment sectors, with a range of exciting career opportunities. All future development within the parish in these sectors should work with further education colleges including but not limited to South Devon College and Plymouth City College to ensure the greatest opportunities are afforded to local people.

6.2.12 Community aspiration; support for training links that reinforce the existing skills base and emerging new types of employment.

Opportunities for the development of employment uses that promote hospitality, tourism, event organisation/management, local traditional, marine and rural skills and safeguarding these for future generations will be encouraged.

The introduction of opportunities for new and emerging clean employment types that include but not limited to marine, technology, graphics, and digital, will also be encouraged.

Development proposals in the above sectors will be supported where they provide training facilities to improve the knowledge and skills of local people.

Development proposals that establish training links with the South West's universities and further/higher education facilities will also be supported.



6.3 Sustainable Transport, Infrastructure, and Connectivity

6.3.1 Background

Parking and public transport issues were within the top five issues raised in the community consultation survey of 2016 (see section 4.3). The key issues raised were:

- Localised "choke" points for vehicles, especially larger ones on the A3122.
- Narrow streets within the historic core of the Town causing conflict between vehicles and pedestrians.
- Delivery and utility vehicles impeding free flow of traffic and many narrow streets.
- Lack of parking spaces and garaging for a number of properties which affects the availability of on street public parking spaces.
- A view that there are insufficient parking spaces in the Town for visitors, residents, local businesses and their employees.
- The suitability and frequency of the seasonal Park and Ride service.
- Insufficient sustainable transport links between Townstal and the Lower Town.
- Access to the growing number of commercial and community facilities in the Upper Town, from Lower Town.
- The lack of a coordinated transport strategy for all those using the town, whether travelling by car or public transport.

These issues not only affect residents throughout the town, but also businesses, residents in the local catchment villages who rely on Dartmouth for shopping and facilities, and visitors, both day visitors and those using holiday accommodation. There is a seasonal variation, given Dartmouth's importance as a tourist and holiday destination. This plan sets out to help solve the current problems of congestion and parking in the Lower Town. It also supports sustainable transport links between the Upper Town, where the bulk of new development is to be located, and the Lower Town.

6.3.2 A Transport Study

Transport challenges in the town are not new, in 2003 DCC commissioned transportation consultants, Parsons Brinckerhoff Ltd, to carry out a study. In the initial Issues report of June 2004 stated; -

"The major transport concerns within the town relate to parking and access and traffic calming and pedestrian areas. We would therefore recommend that potential schemes in these areas be considered as highest priority"

The full report is included in Appendix Q. The recommendations remain relevant today and in the context of this plan. However, they need an update in the light of new policy directions on transportation issues, in particular on sustainability, carbon reduction and the use of electric vehicles. Whilst a number of the minor recommendations have been implemented the report was not taken forward comprehensively by DCC, SHDC or the Town Council. In parallel with the plan process an updated transport study will be commissioned. The following recommendations that have not been taken forward will be revisited; -



- A Community Travel Plan to help communities take ownership of the issues.
- Respect for the latest Devon Local Transport Plan.
- Recommendations for parking respecting narrow streets and steep gradients with a large proportion of parking in Dartmouth is on-street, with only one full-time dedicated car park in the town.
- Relieving congestion in the town centre particularly around St Saviour's Church and the accident data reflects this.
- A joint parking strategy devised by the Town, District and County Councils. This should consider the current stock, the assessed need, the charging and permit policy for parking on and off street.
- A longer-term solution to Dartmouth's parking problems including a new car, bus and coach parking.
- Controlling excessive vehicle speeds across the Parish and within the town consideration of 20mph zones and other, physical, traffic calming measures.

6.3.3 Community aspiration; a transportation study for Dartmouth

It is an aspiration of the Plan that a sustainable solution be found early in the Plan period to manage and control traffic through the town and plan area. The Town Council will commission a Transport Study and work with the stakeholders listed below to achieve this. The Transportation study should update and refresh the recommendations 2004 Parsons Brinckerhoff Study, commissioned by Devon County Council. The brief for the study will be agreed in detail with Devon County Council, South Hams District Council and Dartmouth Town Council. In particular, the study will assess and propose measures in respect of the following; -

- a) The adequacy of existing public parking throughout both the Lower and Upper Town including the Park and Ride facility.
- b) Sites for accommodating further car, coach and bus parking areas should they be required.
- c) A set of parking management proposals to resolve the identified issues in the Lower Town.
- d) Measures to improve regular bus services linking the Lower Town with the Upper Town and with the Park and Ride, the proposed Health and Well Being Centre and adjoining commercial and residential proposed development.
- e) Measures to ensure regular and emergency transport is available for the whole parish to healthcare facilities within the Parish and to Primary Care Facilities in Totnes and Torbay.
- f) Enhancing the relationship between vehicle requirements and the historic and built environment in the Lower Town for the benefit of businesses, residents and visitors.
- g) Pedestrianisation and traffic calming in the centre of the Town.
- h) Traffic improvements to facilitate the safe crossing of the A379 by craft and users when launching and retrieving craft in the area of Coronation Park.



i) Throughout, priority will be given to the introduction and provision of electric powered means of transportation.

The Study's proposals and recommendations will be the subject of a robust engagement and consultation strategy with the community.

6.3.4 Footpaths and cycleways

Public Rights of Way (PRoW), cycle paths and other routes that provide public access not only contribute to physical and mental health but encourage awareness of the natural environment and an appreciation of biodiversity, whilst offering a sustainable network of transport links within the community. The JLP policy SPT12 supports the protection of these routes and encourages their extension. In the JLP SPD para. 3.110 states "There are opportunities to work creatively with landowners to improve connectivity, particularly linking new development sites to existing recreational areas, green spaces, PRoW and other recreational trails. Opportunities to increase, or improve, PRoW alongside new development, will be actively pursued". Strategy 11 within the MCTi report of 2004 sought "to make the natural environment more accessible" by proposing a number of additional footpaths. A list of existing PRoW, and "aspirational" extensions to existing routes which would enable circular walks or improve accessibility for existing routes are listed in Green Space, Environment and Community Table 4 and are shown in Map 6. The definitions, rights and restrictions of the 4 categories of PROW and other types of public access routes can be found on https://www.devon.gov.uk/prow/what-are-publicrights-of-way. A detailed audit of the Public Rights of Way and other paths listed in Table 4 is given in Appendix D. Maintenance of PRoW by DCC should be informed by a process which allows the notification of defects by members of the public and walking groups, such as the Dart Area Landscape Access Group (DALAG), via the website of DTC. Proposals for new footpaths, changes in existing PRoW, new surfaces and structures must follow due legal process and obtain consent of the landowners and the Highways Authority.

Policy DNP ST1: Footpaths and cycleways

The existing PRoW and other access routes to the natural environment of Dartmouth should be protected and enhanced. New development in the Plan area should, where possible, link to a safe footpath network that connects the Parish, and surrounding settlements, and the SW Coast Path. Where appropriate, opportunities to improve and extend the existing network will be sought as part of any development proposals. New and existing footpaths should:

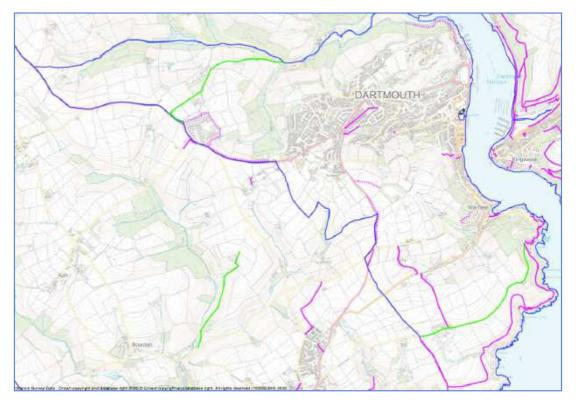
- a) where appropriate and excluding the SW Coast Path promote their use as cycleways;
- b) in consultation with landowners introduce and help establish new routes which include completing the footpath links between Stoke Fleming and Dartmouth on the A379 and linking safely Dartmouth Academy, Jawbones and Crowthers Hill. The route is illustrated on Map 13.
- c) have durable surfacing and effective drainage;
- d) be easy to navigate with discreet signage;
- e) be accessible to those with special needs where feasible;
- f) facilitate the use of electric bikes with charging points at location agreed with Devon County Council;
- g) include improved footbridges and stiles where required.

All mapping in this document has been sourced from Parish Online. © Crown copyright and database right all rights reserved 100022628 2020© Contains Ordnance Survey data Crown Copyright and database right 2020



No new footpath, bridleway or multi access route should have a detrimental impact on wildlife habitats as outlined in the Wildlife Resource Map (Appendix E2) and any future revision.

The existing footpath network is shown in Map 13.



Map 13 PRoW in the Parish lined in pink and green. Proposed extensions lined in pink dotted. Parish boundary lined in blue

6.3.5 Car Parking and Coach Parking

One of the most contentious aspects of land use in Dartmouth is parking facilities. It affects businesses, workers, residents and visitors alike because there is insufficient parking to satisfy all their needs. The problem is particularly severe in the Lower Town. Many properties have no off-street parking facilities. There is, also, little if any available land which might accommodate additional parking provision. These problems are accentuated by new development proposals on particular sites generating new vehicle movements and new/altered access arrangements, often affecting the historic core of the Lower Town. The presence of coach parking within the Parish is essential for bringing in visitors to the town and buses operating locally. The area identified off the A3122 and adjacent to the Park and Ride on Map 14 should be retained for this use. If the future Transport Study recommends amendments to the current arrangements for both the Park and Ride and Coach Parking this requirement will be reviewed in future versions of the Plan.



Policy DNP ST2: Car Parking and Coach Parking

a) Existing public car parking should be managed to support the functional sustainability of the town following the recommendations of the most recent DCC Transport Study (Appendices Q1 and Q2) or any replacement document. Where new development has impacts on public car parking these should be neutral or positive in terms of this requirement.

b) No development will be supported that causes the significant loss of public car parking. Should spaces be relocated there should be no material reduction in their convenience to the town and local centres unless it can be demonstrated that the parking is no longer needed due to changes in vehicle use.

c) Proposals which are likely to generate an increase in car, trailer and boat parking will not be supported, unless designed as part of an overall parking strategy within a development.

d) New residential development including sheltered housing must ensure there is no increase in on-street car parking.

e) Where achievable the indicative on-site parking standards set out in the JLP SPD (2020)⁷ should be met;

1 bedroom	1 space plus 1 space per 3 dwellings for visitors;
2 bedrooms	2 spaces;
3 or more bedrooms	3 spaces.

This standard can be provided off site if such provision would be of greater overall benefit to the functional sustainability of the town and the development in question, and that off-site provision can be guaranteed as permanently available to the development.

f) Parking and charging facilities for electric vehicles, car club/pool vehicles and autonomous vehicles should take priority over petrol and diesel cars. Where new housing development can demonstrate a reduced need for parking due to the utilisation of car club/pool vehicles and autonomous vehicles this will be supported, provided that there are measures in place to support their use.

g) Provision for cycle, ebike, scooter, and motorcycle storage, parking and EV charging should be provided wherever appropriate.

h) New car parking proposals which adversely affect the setting of a development and surrounding landscape features will be discouraged.

i) The area shaded in Map 14 should be safeguarded for coach and bus parking. No other use will be supported unless other suitable locations for coach and bus parking can be found.

⁷ JLP SPD (2020) DEV 29.3 Table 30

All mapping in this document has been sourced from Parish Online. © Crown copyright and database right all rights reserved 100022628 2020© Contains Ordnance Survey data Crown Copyright and database right 2020





Map 14 Area safeguarded for Coach Parking shaded blue.

6.3.6 Broadband

Broadband coverage in the South Hams is falling behind the UK, out of 650 UK parliamentary constituencies, Totnes is ranked 608th for superfast coverage. Within South Hams superfast availability is 78%, compared to a UK average of 95%. In addition, gigabit availability is 18%, compared to the UK average of 36%. This is all exacerbated in large parts of the Plan area which also have poor mobile coverage, leaving some communities completely disconnected from vital online services. The combination of the National and Local Planning context provides adequate justification and evidence for the following policy. To address the rural digital connectivity gap new development will be expected to provide the required industry standard infrastructure to allow for the installation and maintenance of full fibre optic broadband. With broadband technology constantly improving and the continued goals of increasing speed, there is also a requirement to allow for the upgrade of current broadband with minimal disruption to customers.



DNP Inf1 Broadband Infrastructure

This Plan supports the provision of on site infrastructure for the installation of, and allow the future upgrade and maintenance of, fibre optic broadband technology.

a) Developers are encouraged to submit a connectivity statement to set out the proposed broadband provision.

b) New residential and non-residential development should, wherever possible include appropriate open access gigabit capable fibre optic infrastructure to enable high speed and reliable broadband connection in accordance with national and local objectives to increase coverage.

c) The creation of a building to act as a fibre hub to enable fibre connections within the area will be supported.

6.4 Town (urban) Environment (heritage and town centre)

6.4.1 Background

The 2016 community survey responses expressed a desire to strengthen adherence to stricter design principles. There was particular concern about maintaining the character of the Town from inappropriate development, respecting the AONB setting and heritage, concerns regarding infill development, loss of gardens, overdevelopment, lack of parking.

6.4.2 Theme Objectives

- Supporting SHDC towards preparing a Conservation Management Plan for the Dartmouth Conservation area;
- Support design quality on development within and outside the conservation area;
- Identify and respect important views to and from the conservation area and the surrounding AONB;
- Work with the Environment Agency to understand the threats from climate change and risk of flooding of the town and conservation area;
- Ensuring heritage assets are put to viable uses consistent with their conservation;
- Preserve the wider social, cultural, economic and environmental benefits that conservation of the historic environment can bring;
- Ensure new development makes a positive contribution to local character and distinctiveness and respects the heritage of the town centre;
- Mapping and updating a record of heritage assets and non-heritage assets important to the character of the town environment;
- Ensure development around heritage assets respected in design, scale and density.

6.4.3 There may be opportunities for replacement dwellings and conversions and subdivision of plots within the town and settlement boundary. However, this will only be



supported if adequate parking can be provided as outlined in Policy DNP ST2. Any such development which is harmful to the character or appearance of the Dartmouth Conservation Area and the South Devon Area of Outstanding Natural Beauty will not be supported. There are several past examples within the Plan area where proposals to sub-divide plots would compromise the character of the town and the following policy adds clarity to the provisions of the JLP. Details of relevant applications since 2018 have been provided to the LPA, the majority of these were refused or withdrawn.

Policy DNP TE1–Subdivision of existing plots.

The subdivision of existing plots will only be supported where; -

a) There is no loss to the character or environmental quality of the surroundings including the Conservation Area and South Devon AONB;

b) The site is serviced by a suitable existing highway on one or more boundaries;

c) The proposed plot sizes and dwelling sizes are in keeping with other building plots and dwelling sizes in the surrounding area;

d) The amenity of adjoining properties is not compromised;

e) Adequate amenity space provision is made creating useable private garden space for both the existing and proposed dwellings;

f) The existing front building line, where appropriate, is maintained;

g) There is adequate space for off street parking as outlined in Policy DNP ST2.

h) The increase in hard surfaces and resultant surface water run-off is mitigated on-site and does not exacerbate habitat loss and flooding risks.

6.4.4 Past pressure for development and eroding design quality generally has had an adverse impact on the plan area and instilled a general lack of confidence of the proposals assessed through the planning system. Any new development in the plan area should be of the highest quality respecting national, local policy and guidelines including the National Design Guide (January 2021) JLP Policies Dev 20 to 22 and the JLP SPD 2020. All development should be commensurate with its sensitive natural and historic location. It should also contribute to the overall enhancement, improvement and resilience of the area. This applies to both new buildings and spaces and surface treatments. All new development and spaces must apply the Crime Prevention through Environmental Design (CPtED) attributes together with the practices and principles of Secured by Design⁸.

https://www.securedbydesign.com/guidance/design-guides

⁸ Secured by Design guidance including the key attributes of CPtED

All mapping in this document has been sourced from Parish Online. © Crown copyright and database right all rights reserved 100022628 2020© Contains Ordnance Survey data Crown Copyright and database right 2020



Policy DNP TE2: Design Quality throughout the Parish

Development proposals in Dartmouth Parish should demonstrate high quality design and will be supported where; -

a) The design is locally distinctive, reflecting the appearance and character of the area in which the development is to be located. Innovative contemporary design solutions will be supported providing they do not have a detrimental effect on the overall appearance and character of the area.

b) The height, scale and density of development reflects the existing grain, height, density and pattern of development in the surrounding area. The design should be in keeping with the site and its setting and respect the scale, character and siting of existing and surrounding buildings.

c) Strategically important, sensitive and prominent schemes of all scales should be considered at an independent, bespoke Design Review Panel, such an approach is outlined in JLP SPD 2020.⁹ This is of particular importance where proposals impact on the South Devon AONB, Conservation Area and heritage assets.

d) The external materials used should be locally distinctive, natural and where possible sourced within South Devon;

e) Building setbacks reflect adjoining buildings;

f) They incorporate the principles of sustainable and low carbon design as defined by this Plan and Development Plan Policy Dev 32;

g) It has regard to the requirements of CPtED and 'Secured by Design' to minimise the likelihood and fear of crime and acts of anti-social and unacceptable behaviour and community conflict in the built environment;

h) It reduces the dependence on the private car by supporting and connecting directly, where achievable to other more sustainable modes such as walking, cycling and public transport;

i) It retains and protects, wherever possible existing trees, verges, stone walls and hedges in situ. Any lost trees or hedges should be replaced elsewhere on site. Any wall affected should be reinstated;

j) It does not exacerbate flooding risks;

k) Existing footpaths or public rights of way must be retained, or acceptable diversions agreed.

I) There is a safe means of access to the site, that does not result in the unacceptable loss of natural features, or the need to provide excessive widening of local roads.

m) Car parking is provided in accordance with Policy DNP ST2 of this Plan;

n) The infrastructure needs of the development should where possible be in place prior to the commencement of the main development.

6.4.5 Heritage

This plan supports a positive strategy for the conservation and enjoyment of the historic environment of the town centre and wider parish, including heritage assets most at risk through neglect, decay or other threats. Maintaining and enhancing these features in a

⁹ JLP SPD 2020 paragraph 6.12

All mapping in this document has been sourced from Parish Online. © Crown copyright and database right all rights reserved 100022628 2020©Contains Ordnance Survey data Crown Copyright and database right 2020



progressive but sensitive way, so that it remains an attractive destination for residents and visitors alike, will be essential to the future prosperity of the Town. The community as a whole were invited to nominate buildings, structure and other features that they considered should be included on the list of local heritage assets whether designated or non-designated. Great weight shall be given to the conservation of both designated and non-designated heritage assets identified in appendices J1 and J2 Special regard shall be given to the merit of preserving the asset and its setting and any features of special architectural or historic interest which it possesses.

Policy DNP TE3 Safeguarding Designated and Non-Designated heritage assets and the conservation area of Dartmouth

All proposals in the Dartmouth conservation area and in the vicinity of Designated and Non-Designated Heritage Assets must comply fully with National planning policy and the Development Plan relating to the Historic Environment and;-

a) Respect and enhance the Dartmouth Conservation Area and make a positive contribution to the heritage assets and their setting. Have regard to the Dartmouth Conservation Area Appraisal January 2013 including the four extensions to the area. All proposals must give due regard to one of the ten character areas listed below within which the proposal sits. The prevalent traditional materials, finishes and typical building forms outlined in the appraisal should also be respected.

b) Give due regard to the asset and demonstrate an awareness of the Devon Historic Coastal and Market Towns survey (DHCMTS) and the Historic Urban Character Areas (HUCA) for Dartmouth produced by Devon County Council and English Heritage which is included as Appendix J3. Due consideration should be given to the historic character of the area within which a proposal sits.

c) Where relevant, include design features such as setbacks, stone or render walls and roof details that reflect the character and appearance of the surrounding buildings. For extensions, new doors, windows and roofing materials should be of a similar appearance to those used in the construction of the exterior of the original building.

d) Proposals that directly or indirectly affect the significance of Designated Heritage Assets included in Appendix J2 and the following Non-Designated Heritage assets and described in Appendix J1 <u>https://dartmouthplan.org/wp-content/uploads/2021/07/J1-Local-Non-Designated-Heritage-Assets.pdf</u> and illustrated in Map 15 should be judged according to the scale of any harm or loss and the significance of the asset to the parish. Heritage assets that should inform development include archaeological features and historic field boundaries.

LHA1 Telephone Box, Victoria Road

- LHA2 Dartmouth Lower Ferry Landing Slip
- LHA3 Dartmouth Visitor Centre
- LHA4 Pony hoops, Crowthers Hill
- LHA5 Former Norton Heliport Control Tower



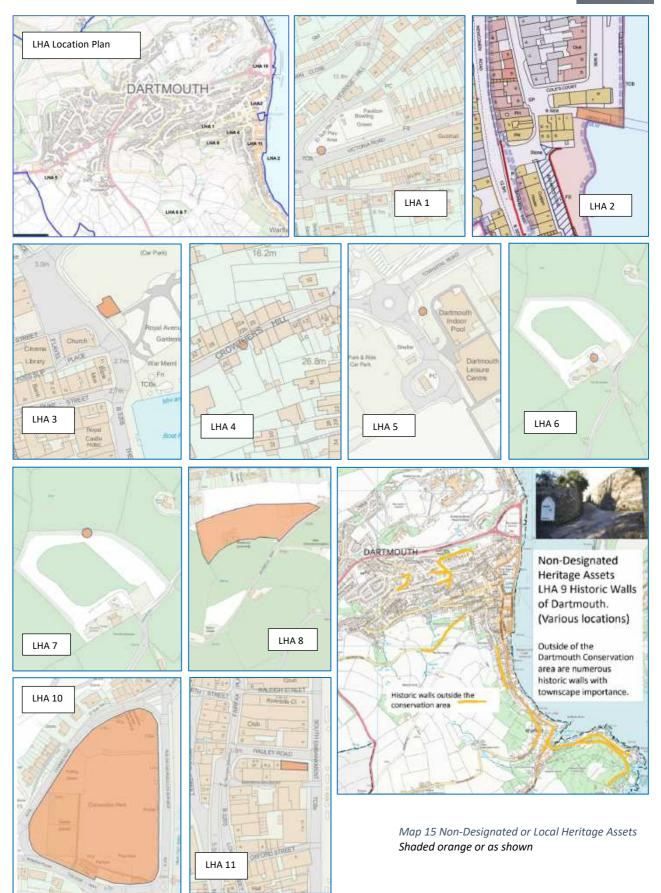
LHA6 Water tower, Jawbones Hill
LHA7 The Armada Memorial Beacon, Jawbones Hill
LHA8 Crosby Meadow
LHA9 Historic walls of Dartmouth in various locations (see Map 15)
LHA10 Coombe Recreation Ground, Coronation Park
LHA11 Dartmouth Cottage Hospital





All mapping in this document has been sourced from Parish Online. © Crown copyright and database right all rights reserved 100022628 2020©Contains Ordnance Survey data Crown Copyright and database right 2020





All mapping in this document has been sourced from Parish Online. © Crown copyright and database right all rights reserved 100022628 2020© Contains Ordnance Survey data Crown Copyright and database right 2020



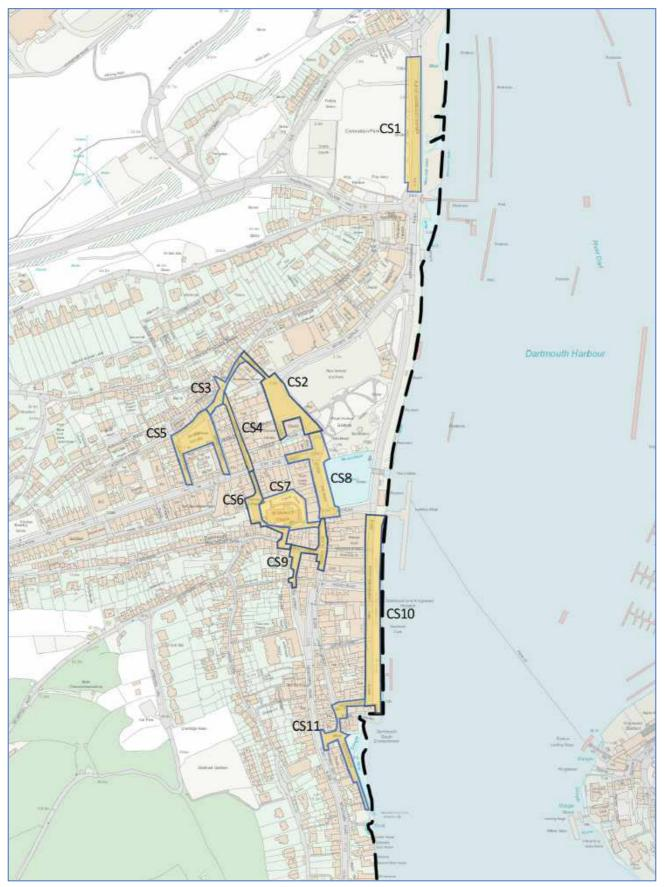
Character	Location
Area	
1	Clarence Hill, Clarence Street, Undercliff, Broadstone and Newport Street
2	Foss Street, Flavel Street, Union Street, Duke Street, Flavel Place, Anzac
	Street, Church Close, and Foss Slip
3	South Embankment, The Quay, Spithead, Hauley Road, Mansion House
	Street, Oxford Street, Lower Street, Giles Court, and Bayards Cove,
4	Market Square, Market Street, Charles Street, Ivy Lane, Lake Street,
	Victoria Place, and Victoria Road
5	Crowthers Hill, Smith Street, Higher Street, Fairfax Place, and Above Town
6	Newcomen Road and Southtown
Extension 1	Ridge Hill, part of the Community Orchard and Mount Boone Lane
Extension 2	Victoria Road and Southford Road
Extension 3	Coronation Park
Extension 4	The southern part of Southtown and Above Town and Warfleet Road

Dartmouth Conservation Area Character Areas, -Source Dartmouth Conservation Area Appraisal January 2013

6.4.6 Civic Spaces, Public Realm and Townscape

This plan sets out to respect, protect and enhance the civic spaces of the town, creating positive places which contribute to people's quality of life, engender local pride and attract visitors. These spaces identified in the Conservation Area appraisal provide a setting for civic buildings, areas for public events, markets and busy thoroughfares. Civic areas identified in the plan are highlighted in yellow in Map 16. Civic spaces should encourage social Interaction and delivering health and wellbeing benefits. Civic spaces are important and the character and quality of them support the civic pride of the town.





Map 16 Location of Civic Spaces(CS) marked in yellow



Policy DNP TE4; Respect, protection and enhancement of civic spaces

The following spaces illustrated in map 16 and Appendix R1 are identified as civic spaces within Dartmouth; -

- CS1 Rue de Courseulles Sur Mer/ Coronation Park Riverside
- CS2 Flavel Place / The Quay
- CS3 Bottom of Brown's Hill / Foss Street
- CS4 Foss Street
- CS5 Market Square
- CS6 Anzac Street
- CS7 St. Saviour's Church (areas to the North, West and South sides)
- CS8 The Quay/Boatfloat
- CS9 Pillory Square (Higher Street/ Smith Street)
- CS10 South Embankment
- CS11 Bayards Cove/ Coles Court

All development in the vicinity of these civic spaces should where appropriate; -

a) Respect, protect and enhance the physical qualities of the space expressed in the Conservation Area appraisal 2013 and the Historic Urban Character areas of the Devon Historic Coastal and Market Towns Survey for Dartmouth 2016.

- b) Support community uses in the space, which can include but not limited to;-
- External seating areas;
- Shared surfaces for vehicles and pedestrians;
- Pedestrian priority;
- Improved public realm including soft landscaping, street furniture, durable and sustainable paving surfaces;
- Public art.
- c) Facilitate greater economic activity in the spaces through external seating, events, dining and temporary 'pop up' uses.
- d) Support active street frontages to attract social interaction and facilitate natural surveillance and the prevention of crime.
- e) Facilitate clear, safe and legible public routes.
- f) Support pedestrianisation on a temporary or permanent basis as and when appropriate.
- g) Facilitate litter and recycling facilities within the spaces.



h) Any loss of car parking spaces within the civic spaces should be re-provided elsewhere within the town and respect the provisions of Policy DNP ST2.

The plan also supports the introduction of new civic spaces within new residential areas that should also respect the above qualities.

6.4.7 Brownfield Land

A core principle of the NPPF is to "encourage the effective use of land by reusing land that has been previously developed (brownfield land), provided that it is not of high environmental value". The plan area's rich heritage, need for affordable housing, and employment space and the natural landscape constraints make the reuse of brownfield land an essential part of the delivery of new sites for development. While it is acknowledged that not all brownfield land is suitable for development, latest statistics from the Homes and Communities Agency indicate an estimated 61,920ha of brownfield land in England. Of this, 54% is derelict or vacant, while the remainder is in use but with potential for redevelopment. DCLG figures (2010) suggest that approximately 35,000ha is considered suitable for housing. The Campaign for Rural England Housing Foresight Report (2014) suggested that brownfield land has the capacity to support over 1.8 million new homes. However, despite the identified high housing capacity, the most recent government figures have shown a decline in the proportion of dwellings delivered on brownfield land. The Housing Needs assessment (Appendix N) recognises the need for affordable housing and more provision for the elderly in Lower Town. The re-development of brownfield land in Lower Town will help address the housing needs of the area and supporting community facilities over the plan period above the JLP allocations for the Dartmouth area. It is recognised that a number of the brownfield sites are at risk of flooding in Flood Zones 2 and 3 (see map 10). Housing development should be directed towards the sites and levels at lowest risk of flooding. Any development proposals considered necessary within the floodplain to achieve the wider sustainability benefits must acknowledge the risks and be fully justified.

Policy. DNP TE5 Brownfield first

This Plan supports prioritising the development of brownfield sites before greenfield sites, other than those allocated in the JLP. This strategy complements the greenfield sites allocated in the JLP whilst seeking to minimise further encroachment on the open countryside and the AONB. Proposals for the redevelopment of brownfield land will be prioritised unless there is proven demand that cannot be met by the brownfield-first approach.

As stated in policy DNP EC3 changes of use resulting in the loss of employment land to the plan area will not be supported.

The conversion of existing buildings is also subject to the other policies of this plan. Priority will be given to new uses that provide maximum community benefit and are appropriate for the site in terms of accessibility and minimum traffic generation.



Proposals for brownfield sites with existing buildings should be brought forward on a comprehensive basis. Applicants are encouraged to prepare a development brief in consultation with the Town Council.

Re-development of brownfield sites should be subject to a comprehensive survey of existing heritage assets and must avoid harm to these assets and protect and enhance the historic environment as set out in national and local policy.

Proposals for the re-development of previously developed sites must comply fully with national policy and guidance and the Development Plan having particular regard to managing flood risk and water quality.



6.5 Housing and homes

6.5.1 Background

There were two main housing concerns and re-occurring themes taken from the Dartmouth 2016 community survey:

- The need for more affordable housing for local people especially the young;
- Restrictions on second homes and to introduce a Principal Residence requirement to control the further development.

6.5.2 The problem of affordability in Dartmouth has been exacerbated by the increasing purchase of the existing housing stock for second homes and holiday lets especially in the lower town. Second homes have increased house prices beyond the means of local people, particularly the young, resulting in them moving to the further extents of Dartmouth or out of parish altogether. In 2020 50% of house sales were to purchasers for holiday lets or second homes (Source: Local Estate Agents).

6.5.3 In view of the challenges of affordability of homes for all ages in the plan area and those associated with an older population a Housing Needs Assessment (HNA) was commissioned in 2021 from consultants AECOM. The full HNA is included in Appendix N and a summary of the key recommendations included below. The recommendations of the HNA are reflected in the housing policies of this Plan.

Housing Needs Assessment 2021 AECOM Consultants

1. Dartmouth's current tenure mix exhibits a lower rate of home ownership than South Hams and England, correspondingly more social renting and similar amounts of private renting and shared ownership. There is an opportunity to lift rates of home ownership in Upper Town, including through affordable routes to ownership, and to address the undersupply of social rented accommodation in Lower Town.

2. The development at Cotton Farm is planned to deliver 89 affordable homes, of which 50% or 45 units will be for affordable rent. The other allocated site at Noss will provide a financial contribution in lieu of onsite provision, which may eventually be collected by Kingswear or Dartmouth. This quantity of expected delivery will go some way towards meeting the needs of Dartmouth households, although it leaves a shortfall of approximately 40 units – a conservative figure that does not take into account the tendency of local households in need to be ineligible or not apply, nor the mismatch between the need and supply of affordable rented homes by size. There is therefore a clear case to maximise the delivery of affordable rented housing in Dartmouth wherever possible, as part of Section 106 obligations on allocated sites and any potential community-led or exception schemes. The estimate of potential demand for affordable housing for sale is in the region of 25 homes per annum however there is no policy or legal obligation on the part either of the Local Authority or Neighbourhood Plan to meet such needs in full.

3. Between the 2001 and 2011 Censuses, Upper Town experienced a significant 134% increase in private renting. This trend, which exceeds the pattern nationwide, is often an indicator of the declining affordability of home ownership. While rates of private renting are not especially low in Dartmouth, high-quality and affordable private renting can perform an important function in the market for key workers, young households, and others.

4. Home values in Dartmouth have increased over the last ten years, with the result that the median home now costs around £55,000 more than in 2011. The current median house price is £335,000 for Dartmouth as a whole, the median is £185,000 in Upper Town and £430,000 in Lower Town.

5. There is evidence of intense competition for rental properties in Dartmouth. The speed at which new lettings are taken up, being a signal of demand outstripping supply, is closely associated with price increases. However, it also presents a broader problem: even if rents were to be affordable, there may simply not be enough rented housing to meet local needs.

6. There is a relatively large group of households in Dartmouth who may be able to afford to rent privately but cannot afford home ownership. They are typically earning between around £21,000 per year (at which point entry-level rents become affordable) and £41,000 (at which point entry-level market sale homes become affordable – in Upper Town only). This 'can rent, can't buy' cohort may benefit from the range of affordable home ownership products such as First Homes and shared ownership. These products would provide value to different segments of the local population, with shared ownership (25%) and rent to buy potentially allowing lower earning households to get a foot on the housing ladder, while First Homes – which should be delivered at the maximum possible discount level of 50% – provides better long-term support to those with slightly higher incomes.

7. For Dartmouth as a whole the demographic mix is imbalanced in favour of older households (when compared to the district and country). Therefore, to attain greater balance between population age brackets, **an intervention would be needed to favour the dwelling sizes preferred by younger people**. these are homes with fewer bedrooms. As such, the recommended mix might be balanced out to promote more smaller properties (chiefly those with 2 bedrooms since 1 bedroom homes are well supplied already). To a degree, the balance could be achieved through greater circulation of Dartmouth households between Upper and Lower Town, rather than through new construction. While this is not a matter the Neighbourhood Plan can directly control, any efforts to dissolve the affordability barrier between the two areas or to provide diversity by directing larger homes to Upper Town and more affordable options to Lower Town, could be beneficial.

8. While it is certainly the case that many older households wish to under-occupy their homes in order to accommodate guests and possessions, and will have the financial capability to do so, there may also be an **opportunity to improve Dartmouth's offering to older households through new developments aimed at downsizers with well thought-out, adaptable and high-quality designs**. The HNA suggests that **focusing the provision and adaptation of age-friendly housing in Lower Town** would best serve the local population and avoid moves away from existing social and support networks, it also states that there is also an opportunity to create more balanced communities by delivering such housing in Upper Town to encourage circulation of age groups between the two areas.

9. While the serious and worsening challenge of housing affordability can be combatted through the provision of subsidised tenures, the affordability of market housing can be generally improved by **delivering smaller and/or denser housing types**.

10. The potential need for specialist housing with some form of additional care for older people is estimated at a range of 98 to 126 specialist accommodation units during the Plan period. These estimates are based on the projected growth of the older population, thereby assuming that today's older households are already well accommodated. The need for sheltered housing may be the focus of any additional provision in the area beyond the existing allocations. That said, this need is by definition driven by those with less severe support needs, which have the potential to be met though adaptations to the existing housing stock. Another avenue is to require standards of accessibility and adaptability in new development to be met at more ambitious levels than those mandated in the JLP.

6.5.4 There is evidence of housing need for the elderly, especially Extra Care Housing (ECH), this is provided in the Extra Care Housing Study commissioned by Devon County Council (2009) and refreshed in August 2015 (included in Appendix H1).



6.5.5 This plan sets out to help redress the historic imbalance of housing provision locally. This is expressed and supported in Policy Dev 8 and paragraph 4.11 for Thriving Towns and Villages in the JLP SPD adopted July 2020.

6.5.6 This plan supports the provision of First Homes for young families. In the Government's response to the 2020 consultation on First Homes, they said;

'Yet we acknowledge that in some parts of the country where property prices are very high a 30% discount(for First Homes) may not be sufficient to make homes affordable LPAs will therefore be able to require a higher minimum discount of either 40% or 50% on First Homes built in their local area, provided they are able to evidence the need for and viability of homes at this higher discount rate through the local plan making process.'

6.5.7 SHDC advise that they would be seeking, subject to viability a higher First Home discount in parts of the district where property prices are very high, such as Dartmouth, Salcombe, Newton & Noss. The District's Affordable housing team support higher discounts be included in Neighbourhood Plans.

6.5.8 Planned housing development

Taken together, Dartmouth (JLP TTV4) and Noss (JLP TTV5) provide 576 new homes, providing a varied mix of dwelling types, size, and tenures. It is, therefore, not the intention of this plan to consider or support any additional sites other that the support for infill development and delivery of affordable homes through rural exception sites.

Policy DNP H1 - Market Housing

The principle of new market housing on infill sites is supported within the settlement boundary. In addition, market housing forming part of an exception site as set out in Policy DNP H2 where it is required to cross subsidise the affordable housing scheme will be supported. All development should meet the following requirements; -

a) The housing should respond to local housing needs in terms of type, size, and tenure.

b) Consideration should be given to provision of places for housing for the increasing number of older people in the parish in the form of market sale sheltered, specialist accommodation, extra care, or assisted living housing. By further consideration of older people this Plan also supports opportunities for existing residents to downsize and make more larger units available to the market.

c) Higher standards of accessibility, adaptability and for wheelchair users should be considered beyond the JLP as evidence by the 2021 Housing Needs Assessment prepared for this Plan.



6.5.9 Affordable Housing

The need for affordable housing was a common theme expressed in the 2016 public survey. South Hams is generally an expensive area with a combination of high house process and low earnings. This plan will support the delivery of housing, which provides homes for local people, which is truly affordable whether for rent or purchase, delivered through existing allocated sites within the JLP and or Rural Exception sites. There is a particular necessity to provide suitable housing for young people to ensure key workers can live and work in Dartmouth to ensure the viability of the local economy. In 2021 141 households registered on Devon Home Choice who have a postal address of Dartmouth. 30 households are considered to have a high or medium need.

edroom Need	Band B High Housing Need	Band C Medium Housing Need	Band D Low Housing Need	Band E No Housing Need	Total
18	9	2	40	31	
2B	2	6	4	28	
38	1	5	1	7	
4B	3	1	0	0	
6B	1	0	0	0	
Total	16	14	45	66	141

Source: SHDC Housing Specialist May 2021 South Hams District Council

6.5.10 There may well be more people than this in need of affordable housing in Dartmouth, not everyone is registered on the Council's housing waiting list. The principal affordable housing provision for Dartmouth would rely on the Cotton Farm development, out of the total of 450 dwellings this is total of 89 affordable houses and apartments. The provision of affordable housing is divided into two tenures: 50% Affordable Rent (max 80% of local market rents) 50% Intermediate (Discount market houses or shared ownership) The mix of dwellings will be:

Mix of affordable	Mix of affordable housing at Cotton Farm			
	nos	%		
1 bed	13	15		
2 bed	40	45		
3 bed	27	30		
4bed	9	10		
Totals	89	100		

6.5.11 The rate of delivery at Cotton (market and affordable housing) although this is subject to change is as follows:



Predicted rate of delivery (market and affordable housing) at Cotton Farm						
Fredicted rate of de	lively (illaike					
Year	2021	2022	2023	2024	2025-34	
No of Dwellings	15	40	40	50	305	450
						Total

The first Phase of 116 dwellings will be front loaded with 30% affordable housing consisting of 1 and 2 bed apartments and 2 and 3 bed houses.

6.5.12 The affordable provision at Noss is by way of a Section 106 contribution, SHDC have confirmed that the monies may be allocated to Dartmouth or Kingswear as a contribution towards affordable housing and that this is the expectation of the Town Council.

6.5.13 At present there is an immediate shortfall of supply and mix of dwellings set against the households registered on Devon Home Choice. The provision of affordable housing at Cotton, which has been agreed with SHDC in terms of provision and mix will be over a number of years. Clearly, the pressure to provide more affordable housing in Dartmouth will not abate in the future. The Dartmouth Neighbourhood Plan would support Exception Sites and Community led projects to provide more affordable housing.

Policy DNP H2- Exception Sites outside the settlement boundary

The use of Exception Sites adjoining the settlement boundary to deliver affordable housing will be supported where they comply with National and Development Plan policy and the policies of this plan. A site will only be supported if; -

a) It meets a proven need for affordable housing for local people.

b) The proposal reflects the character and scale of the parish and would be physically integrated with it in terms of design, scale, and pedestrian access.

c) The proposal conserves and enhances the landscape, scenic and natural beauty of the AONB and the design is in conformity with the latest South Devon AONB Management Plan and AONB Planning Guidance.

Cross subsidy through the provision of open market housing on the scheme will only be supported where it ensures the delivery of the affordable housing and should be the minimum number of open market dwellings necessary to ensure the delivery of affordable housing as part of the same development proposal, to be demonstrated by a viability appraisal of the full scheme.



Policy DNP H3 Affordable Housing.

Proposals for affordable housing development within the settlement boundary or as exception sites will be supported where; -

a) The number of affordable homes to be delivered is in line with the need as defined by Devon Homes Choice, the local affordable housing register or up to date Local Housing Needs Assessment in place at the time and where a need has been identified, this includes custom and self-build plots where feasible.

b) Affordability is determined with consideration of the particular circumstances of Dartmouth, namely high average property prices and low salaries.

c) The range and size of dwellings especially single bed units is in line with the need as defined by Devon Homes Choice or the local affordable housing register or Local Housing Needs Assessment register in place at the time.

d) Discounted 'First Homes' for young families shall be provided in line with National policy and guidance. Discounts should be 50% on the new home price to ensure First Homes are affordable to local incomes, subject to viability.

e) Homes should be occupied by people with a demonstrable local connection to the Parish which is defined within the SHDC Adopted Local Allocation Policy (2017). The early and urgent needs of key workers including teachers, healthcare workers, fire brigade and lifeboat crew should be considered exceptional circumstances under the provisions of the allocation policy.

f) Affordable housing for sale is subject to a legal restriction to ensure the homes remain affordable and that the discount is maintained in perpetuity.

g) Development in or within the visual impact of the AONB conserves and enhances the landscape, scenic and natural beauty of the AONB and the design is in compliance with the latest South Devon AONB Management Plan and AONB Planning Guidance.

Such developments could include proposals for Community Led Housing.

6.5.14 Second Homes

Dartmouth is a desirable holiday destination. As with many other coastal locations, there has been an increase in the purchase of the housing stock for second homes and holiday lets increasing house prices and displacing local people, especially the young. The survey of the local community carried out in 2016 raised concerns about the impact second homes on the balance and viability of home ownership, house prices and the effect on the community. Many of the responses of the survey asked for restrictions on second homes and to devise a Principal Residence Policy to control the further development of second homes.



6.5.15 A survey was carried out by the plan group of existing residential properties in the parish and a review of data held within the census, valuation records, electoral role and properties registered as businesses, this is included as Appendix H2 This survey indicates that in 2020 Dartmouth has a significantly higher number of second homes than in 2010. In 2011 it was 22.6% which was already above the 20% threshold commonly used as a benchmark figure in relation to the inclusion of a principal residence provision in a plan. At the end of November 2020, it stands at 37.8%. The survey also indicated that in Lower Town the number of second homes is far higher than the average and is in the region of 51.2% The river or sea views and level walks to tourist related facilities in this area make it area particularly attractive for second home owners and holiday lettings.

6.5.16 The policy below will support the housing needs of local people and bring greater balance and mixture to the local housing market and create new opportunities for people to live and work here and strengthen the community and local economy. This policy applies to all new build development both allocated and windfall sites where open market housing is proposed within the plan area.

6.5.17 SHDC supports in principle the inclusion of a Principal Residence Requirement within Neighbourhood Plans where such a requirement is justified. In response to the question from the JLP Examination Inspectors whether 'a restriction on the use of new dwellings as holiday homes was justified in the South Hams? 'JLP Council's response was as follows: ¹⁰

8.94 The number of homes not used as primary residence is particularly high in the South Hams part of the TTV. Both South Hams and West Devon received a substantial sum of money to deliver more affordable homes through the Community Housing Fund in recognition of this. Evidence also exists of in HO3, HO9, TP3, SHMA and CTB1 (council tax reports) and the Strategic Housing Market Assessment Part 1: The Housing Market Area and Updating the Objectively Assessed Need (HO13).

8.95 At this time it is considered that the appropriate mechanism to bring such a policy forward is a Neighbourhood Plan. It is through NO (sic) that the above District / Borough wide evidence can be reviewed, analysed and supplemented with a view to informing the need, justification and effectiveness of a restrictive policy.

8.96 To this end the Council (South Hams) resolution of 15 December 2016 stated that 'this Council notes the ruling of the High Court (Case No: CO/2241/2016) in support of a housing policy known as 'H2. Full Time Principal Residence Requirement' as set out in St Ives Area Neighbourhood Development Plan and which provides that: 'New second homes and holiday lets will not be permitted at any time ...' and 'supports Town and Parish Councils within the South Hams District to adopt similar policies in their own Neighbourhood Development Plan'

^{10 10}PSWDJLP Examination Hearing Statement Matter 8 Question 8.5(vi)

https://www.plymouth.gov.uk/sites/default/files/JLPCouncilsResponseMatter8PolicyAreaStrategiesThrivingTownsVillages.pdf

All mapping in this document has been sourced from Parish Online. © Crown copyright and database right all rights reserved 100022628 2020© Contains Ordnance Survey data Crown Copyright and database right 2020



Policy DNP H4 - Principal Residence

Due to the impact upon the local housing market, economy, and community of second or holiday homes, new open market housing, excluding replacement dwellings, will only be supported where there is a restriction to ensure its occupancy as a principal residence guaranteed through a planning condition or legal agreement. This policy applies to all new build development both allocated and windfall sites where open market housing is proposed and conversion of existing buildings within the Neighbourhood Plan Area.

Principal residence is defined as one occupied as the residents' sole or main residence, where the residents spend the majority of their time when not working away from home. The condition or obligation on new open market homes will require that they are occupied only as the primary (principal) residence of those persons entitled to occupy them.

Occupiers of homes with a Principal Residence condition will be required to keep proof that they are meeting the obligation or condition and will be obliged to provide this proof if and when SHDC requests this information. Proof of Principal Residence includes but is not limited to residents being registered on the local electoral register and being registered for and attending local services including healthcare, and schools.

A replacement dwelling is defined as a single new build dwelling replacing an existing dwelling. of equivalent size and design as the original dwelling.

New unrestricted market homes will not be supported at any time.

6.5.18 Housing for Older People

Dartmouth has an ageing population increasingly living alone. The 2011 census indicated 35% of the total Dartmouth parish population was over 60 years of age and this trend is rising. There is a growing demand for smaller dwellings for older people who wish to downsize or require to maintain their independence but with assisted living. This plan does not support the loss of any existing homes for older people and supports new assisted living schemes, residential care and nursing homes. The Cotton development is in negotiation to provide an assisted living scheme of approximately 55 apartments, this is welcome but may not address the full need for the plan period. Many older households wish to under-occupy their homes in order to accommodate guests and possessions and will have the financial capability to do so. This Plan sets out to improve Dartmouth's offering to older households through new developments aimed at downsizers with well thought-out, adaptable and high-quality designs.

6.5.19 The Dartmouth Housing Needs Assessment 2021 (HNA) included in Appendix N Supports the need for specialist housing with some form of additional care for older people which is estimated at a range of 98 to 126 specialist accommodation units of older people during the Plan period. The need for sheltered housing may be the focus of any additional provision in the area beyond the existing allocations. This need is by definition driven by those with less severe support needs, which also have the potential to be met though adaptations to the existing housing stock.



6.5.20 Another recommendation of the HNA is to require standards of accessibility and adaptability in new development to be met at more ambitious levels than those mandated in the JLP. Policy DEV9 requires that at least 20% of dwellings on schemes of 5 or more dwellings should meet national standards for accessibility and adaptability (Category M4(2)), and at least 2% of dwellings on schemes of 50 or more dwellings should meet national standard for wheelchair users (Category M4(3)). The evidence gathered in the HNA justifies seeking a higher target in Dartmouth where viable.

Policy DNP H5 Specialist Accommodation for Older People, Residential Care Nursing Homes and loss of Existing Residential Care.

a) Additional Specialist Residential care provision will be supported in the Plan area. This should be provided with reference to up-to-date evidence of need (including the Dartmouth Housing Needs Assessment 2021 (HNA)) The provision may comprise; -

- Extra Care
- Sheltered Housing
- Affordable Specialist Accommodation
- Market Specialist Accommodation

b) Loss of existing residential care and nursing homes for older people

The change of use or redevelopment of a care home or nursing home will only be supported where there is a proven absence of demand for the continuation of the use and the site has been marketed effectively for such use over a period of at least 12 months. In circumstances where the loss of an existing care home or nursing home is supported in principle, the site should be considered for an alternative provision for the elderly if viable, such as the provision of dwellings specifically designed for the elderly, and subject to an occupancy restriction to ensure that the dwellings are used for this purpose in perpetuity.

c) Proposals for new development for older people (which may form part of developments of mixed ages and tenures) should comply with all the other housing policies of this plan and should be on previously developed land or sites within the settlement boundary, within easy access to local centres and meet the other policies of the plan, including those relating to design quality. Any new development should ensure that the appearance and character of the town or surrounding countryside are not harmed.

d) Design Standards for Specialist Accommodation for older people

Where viable the access standards should exceed the provisions of JLP Policy DEV9 against national standards for accessibility and adaptability (Category M4(2)), and for wheelchair users (Category M4(3)).



6.6 Health and Wellbeing

6.6.1 Background

JLP Strategic Objective SO6 promotes: *"school, health, and recreation facilities of a high quality in order to reinforce strong communities."*

6.6.2 Health Facilities

Health facilities in the plan area will need to enable the delivery of services to meet the needs of the expected increase in population over the plan period including the new West Dart neighbourhood. In addition, the latest available estimates published by the Devon and Wellbeing Organisation in its Joint Strategic Needs Assessment for Dartmouth carried out in 2013/14 concluded that between the 2011 Census and 2020 the number of people 85 and over in Dartmouth would increase by 49.6%. A subsequent report of 2017 noted that Dartmouth had one of the fastest ageing demographics in Devon but did not have specific statistics for the town separately. It concluded that overall numbers over 85 in the whole of Devon would increase from 28100 in 2017 to 61500 by 2039. With a projection of a 118% increase there will be increased health and social care need across Devon. Dartmouth, having a high proportion of more elderly residents is likely to have higher levels of demand than other towns.

To meet the growing demand within human resource and financial constraints the NHS at national, system (Devon) and local level are developing Long Term Plans for the way in which services are delivered. Following its creation as the country's first integrated care Trust, TSDNHSFT has pursued a care model which aims to provide more services close to people's homes and in their communities. Following a consultation led by South Devon CCG, the Dartmouth Cottage Hospital closed in 2017 and a new H&WC was proposed which is currently under construction in Upper Town which is: due for completion late summer 2022. While the loss of the Cottage Hospital is keenly felt in some sections of the community, the new H&WC will bring together primary, secondary, and voluntary health services in a modern facility enabling greater integration of care. The new facility; -

- Allows space for future expansion in line with the planned population growth at Little Cotton Farm and the ageing demographic of the plan area;
- Ensures good access by car and public transport as a result of parking provision and existing and potential improved bus links between Lower and Upper Town;
- Improves access for that part of the community in greatest economic and social need thereby helping to address health inequalities.

The relocation of facilities and services from the Lower Town to the Upper Town is a source of concern locally, particularly given the older profile of residents in the Lower Town. Access to urgent and emergency care is a particular concern for residents given the relative inaccessibility of the town and the additional numbers of visitors in the tourist season. Currently the Dartmouth GP practice is commissioned to provide a limited service which is not well publicised. Devon CCG is currently undertaking a review of minor injury provision across its footprint which might address such concerns.



The relocation of services within the plan area means that the former hospital is now surplus to the Trust's requirements. Indeed, its disposal forms part of the funding package agreed for the new H&WC. At the current time there are no firm proposals for the future of Dartmouth Clinic at Zion Place which may be retained to support new ways of working in a post pandemic world.

There is an expectation within the local community that the redevelopment/reuse of former health facilities should address community needs. This might be provision of affordable and/or key worker housing or other possible community uses such as a first aid facility, community creche and meeting place. A recent (late 2021) survey of local views commissioned by TSDNHSFT and Dartmouth Town Council and undertaken by independent body, Healthwatch, has sought community input on possible future uses for the hospital building including these options. The results of this survey will be posted on the Dartmouth Neighbourhood Plan website when the information is released by the TSDNHSFT.

The TSDNHSFT is committed to work closely with the local community to unlock 'social value' from the former hospital site. The Trust's preferred approach is for a community bid led by Dartmouth Town Council for the site providing that this meets its financial and fiduciary responsibilities. Those responsibilities include the planned use of receipts from the disposal of the hospital to part fund the H&WC as a 21st century facility to serve the health needs of Dartmouth and surrounding villages. Only if no acceptable community bid is forthcoming within agreed timescales will TSDNHSFT proceed with an open market disposal.

The Trust approach to the re-use of the Trust assets has been to continue to develop in a way which reflects the existence of a covenant. This applies to a small part of the hospital site. TSDNHSFT as current guardians of the property on behalf of the NHS, acknowledge both the spirit of the covenant which was for the benefit of the community and the views provided by the community. It will, accordingly, wish to ensure that this is recognised by creation of suitable community benefit.



6.6.3 Community Aspiration; Healthcare for Dartmouth

a) There should be adequate GP provision within the Parish including out of hours care, for an expanding population with minimal waiting times for patients and choice of seeing their own GP. Suitable and safe reception and waiting areas and links to in-house pharmacy.

b) Easy access for the whole population to the wider multi-disciplinary health team is available ideally within the same building, including physiotherapy, pharmacy, mental health nurses and nurse prescribers.

c) Adequate provision of NHS Dental Care for the whole population.

d) Ensure adequate pharmacy services at both the new Health and Wellbeing Centre and in the Centre of town.

e) Ensure adequate district nurse, health visitor, midwifery, occupational therapy and "hospital at home" provision for all who require these services, to enable home based care as far as possible, linked with both GP and hospital based clinicians.

f) Ensure that health and social care are effectively coordinated for all patients and that third sector (voluntary) care is best embedded in the system.

g) When access to urgent medical services is not available within an appropriate time frame, consideration should be given to expansion of services if feasible. Access to emergency medical services should be provided safely with a rapid and efficient ambulance service within accepted national time frame standards.



Policy DNP HW1 Re-use of the former hospital site and health centre Zion Place.

This plan supports maintaining community provision and facilities capable of being used to serve the health and wellbeing of the local and visitor population in Lower Town on the sites shown in Map 17 once the facilities to be provided in the new Health and Wellbeing Centre (H&WC) at the top of town are established.

The development of briefs for these sites, in advance of any planning applications, which gives residents and businesses the opportunity to shape the future of the former hospital site is encouraged. The following requirements should be addressed in preparing the briefs: -

• The provision of community space capable of supporting health and social care facilities/services and first aid, particularly for the use of residents of and visitors to Lower Town;

• The massing and design of the development of the hospital site given its prominent location as part of Dartmouth's historic waterfront and Conservation Area;

• Redevelopment of the sites should be subject to a comprehensive survey of existing heritage assets and must avoid harm to these assets and protect and enhance the historic environment as set out in national and local policy.

• Meet national policy and guidance requirements regarding flood risk ensuring that as well as being safe from flooding over its lifetime, the proposed development will contribute to reducing the overall flood risk of the town and safeguard water quality.

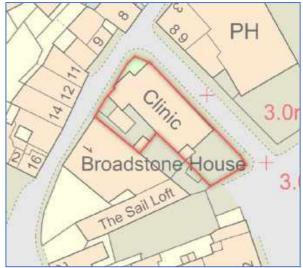
• Other relevant policies as contained in the Development Plan.

A key purpose of the development briefs should establish the balance to be struck between the commercial/residential market, the provision of affordable/ key worker housing, if required, and community uses.





Map 17a Former Hospital Site lined in red



Map 17b Health Centre Zion Place lined in red



6.6.4 Community Facilities

As stated in the green environment section the social and health benefits, both physical and mental, provided by open green spaces are supplemented in Dartmouth by a range of facilities for play, sports and leisure. Provision for such facilities is enshrined in para 96 of the NPPF. There will be increased demand and pressure on open space now that a large number of new homes is being built during the plan period at the Cotton Farm development, on the very margin of our Parish. The open space, sport and recreational (OSSR) provision for the parish is being updated as a result of this additional demand and reflected in this plan. NPPF para. 97 places emphasis on safeguarding existing provision of community facilities. These principles are supported within the JLP policies DEV3 and 4.

6.6.5 There is the wide range of community organisations in the Town. The plan group has engaged with the community groups, identified the facilities and venues they use and understand their importance to the Dartmouth community (see Dartmouth OSSR Appendix C). The main objectives include; -

- to support, preserve and sustain the wide range of community facilities in Dartmouth for the continued health and well- being of the community and visitors;
- Identify deficiencies in the existing community facilities within the plan area;
- Support the opportunities for enhancing community facilities or creating new ones.

6.6.6 Whilst overall provision in Dartmouth is in line with recommended levels there are deficiencies in certain categories and improvements required in individual sites. An audit of these sites was undertaken, and the quality of provision assessed by conversations with users and through verbal and email correspondence with a number of stakeholders; -

Dartmouth and District Sports Association Dartmouth Amateur Athletic Club Dartmouth Amateur Rowing Club Dartmouth Rugby Union Football Club **Dartmouth Association Football Club** Dartmouth and District Cricket Club Dartmouth Club de Petanque Dartmouth Yacht Club and its canoe section **Dartmouth Hockey Club** Dartmouth Bowling Club Dartmouth Gig Club Dartmouth Jubilee Tennis Club Dartmouth Leisure Centre Dart Valley U3A Walking Group Dart Area Landscape Access Group Walk and Talk Group

6.6.7 The inventory of Community facilities and their assessment is contained in Green Space, Environment and Community Table 4 and Appendix C3. The concerns raised during consultation are summarised below.



6.6.8 Play Facilities (LAPs, LEAP, NEAP)

Generally, the present spread of LEAP facilities within the upper and lower town areas should be retained. The LEAP play area in Victory Road is derelict and in an unsuitable location for this purpose and should be permanently decommissioned. It is temporarily fenced off by agreement between SHDC and DTC, but it is still accessible for antisocial activities. The resultant deficiency in LEAP provision should be rectified and the possibility of providing a LAP/LEAP within the Rock Park area should be explored.

6.6.9 Sport and Leisure use at Norton Field.

This large open area, 3.57ha, is the only facility of its kind in the Parish justifying its nomination for Local Green Space (see Green Space, Environment and Community Tables 2 and 3). It is on relatively flat ground, is conveniently located for Townstal with its younger population and adjacent to the West Dart development, and there is parking provision adjacent. Despite this it is underutilised because of its serious deficiencies. The Dartmouth Community Plan, MCTi 2004 recognised the importance of the Norton Field sports facility and listed a number of enhancements. These included provision for; -

- A floodlit all weather hockey pitch
- A floodlit grass pitch
- A cricket square and pitch
- A 200 m athletics practice track and athletics field sports facility
- Skateboard and BMX biking facilities

Dartmouth and District Sports Association has undertaken its own assessment of the various bids for facilities on Norton Field. Their evidence in presented in Appendix C. Policy DEV 4 in the JLP places emphasis on the importance of playing pitches in the health and welfare of communities. It is understood that a Playing Pitch Strategy is presently under review by SHDC, and it was hoped would produce its recommendations by Spring 2021. However, it is believed that the improvements at Norton Field are consistent with the aims and need identified by the SHDC OSSR report of 2017, prepared for the development of the JLP. Norton Field should receive the highest priority for major improvements as funds become available. The existing rugby pitch and the seasonal athletic provision for field and track events should be retained and enhanced. A sports centre should be provided with shower and changing facilities for 2 teams/genders and officials, secure storage and an area for social events. This may be on ground behind the Leisure Centre, presently occupied by a Skate park, which could be sited elsewhere with improved surveillance and more challenging facilities.

6.6.10 Coronation Park

A single storey shelter and storage facility should be provided on Coronation Park as funds become available. Such a facility must be sensitively designed and located that does not conflict with the proposed designation of the park as a Local Green Space. It could be located in the SW corner adjacent to the retaining wall in an area near to the tennis courts.



Policy DNP HW2, Open Space and Recreation

The following open space and recreation facilities have been identified as having importance to the community: -

- *I.* Victoria Road (LEAP)
- II. Collingwood Road (LEAP)
- III. Britannia Avenue/ Davis Road (LEAP)
- IV. Archway Drive (LEAP)
- V. Skate Park
- VI. Coronation Park
- VII. Leisure Centre and Indoor Pool
- VIII. Outdoor Pool
- *IX.* Bowling Green
- X. Norton Field
- XI. Tennis Court, Rock Park, Townstal
- XII. Football Ground
- XIII. North Embankment Slipway
- XIV. Warfleet Creek Slipway

1. Existing open space, sports and recreational buildings and land, including playing fields, should not be built on unless:

a) an assessment has been undertaken which has clearly shown the open space, buildings, or land to be surplus to requirements; or

b) the loss resulting from the proposed development would be replaced by equivalent or better provision in terms of quantity and quality in a suitable location; or

c) the development is for alternative sports and recreational provision, the benefits of which clearly outweigh the loss of the current or former use.

2. New residential development will where practicable be expected to deliver new community facilities including Open Space, Sports and Recreation (OSSR) facilities on site. On smaller sites or where this is not practicable a planning obligation will be sought to mitigate the impact of new residents through new and improved provision in an appropriate location. For OSSR facilities this should be in accordance with the priorities and projects identified in the latest SHDC and DTC OSSR Plans and SHDC's Playing Pitch Strategy.



3.Proposals that involve the use of land in the countryside to facilitate and enhance informal recreational activities and access related to the enjoyment and interpretation of the countryside will be supported where they would not have an adverse effect on the AONB, countryside, historic environment, and other land uses in the vicinity. Any proposals that improve access to existing public rights of way will be supported.

4. Proposals that promote the public awareness and enjoyment of the historic and natural environment such as heritage and nature trails will be supported. Any future development should include the appropriate enhancement of adjacent heritage and nature trails.

5. Ancillary facilities to open and recreational spaces must, where practicable, be accommodated in existing buildings. New facilities should be in keeping with their surroundings and respect policy DNP TE2 (Design Quality throughout the Parish).

6.6.11 Emergency and Community Services

The existing ambulance and fire services support facilities located on College Way provide an essential service to the town. Accommodation for a local police presence has also been added to the site recently. Other uses on this site will not be supported.

Policy DNP HW3. Community Facilities

The area shaded in Map 18 is safeguarded for emergency and community services to serve the Parish, a change of use will only be supported if the facilities are replaced by facilities of equal or higher quality, economic viability and value to the community or it can be demonstrated they are no longer needed.





Map 18 Emergency and Community services shaded in pink.

6.6.12 Access to the river

Residents and visitors require ready access to launch small motorboats, dinghies and an increasingly wide range of personal water craft; canoes, kayaks and stand up paddleboards (SUP). The volume of this sport has increased enormously in recent years www.dartharbour.org/news-and-notices/news/2020/09/18 . Provision of safe storage facilities for boats, and trailers has been provided by SHDC in recent years, and now provision falls to DTC. JLP DEV 3.2 confirms that *"access to the water such as to the sea, estuaries and rivers/etc. for recreation, whether alongside, on, or in the water, is of key importance to the Plan Area."* At present in Dartmouth there is a narrow slip adjacent to the Higher Ferry and an improved safer, wider, and easier to access slipway with associated short-term parking is proposed for the North embankment (see Map 19) which will provide much needed extra capacity. The launch slip at Warfleet Creek is associated with a storage rack facility, SUPs are being launched here with increasing frequency. The present launch and boat and trailer storage facilities in Warfleet and at the Higher Ferry are over capacity.

6.6.13 The main boat and trailer storage capacity is in the northern area of Coronation Park. Users have pointed out the dangerous issue of visibility when crossing the road from Coronation Park to the slip adjacent to the Higher Ferry with vehicles crossing the queue for the ferry close to this point. This is exacerbated when pedestrians are transporting watercraft and when the top of the slip is cluttered with large vehicles and trailers whilst their owners launch their vessels. This plan supports improved and safe access to the river especially at the Higher Ferry. The existing traffic system controlling alternating entry to the Higher ferry or the passage of cars into the town should have a pedestrian phase added to allow boaters to cross

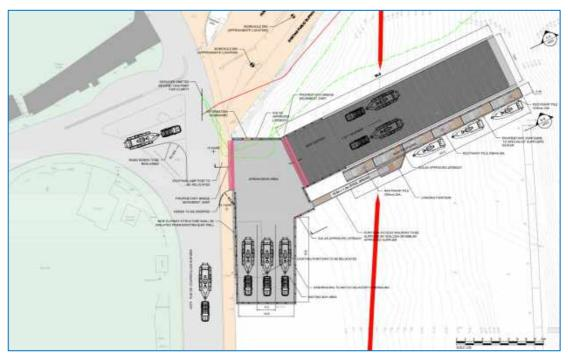


the road in safety. Provision should also be made for short term parking of vehicles and trailers whilst watercraft are launched and secured.

Policy DNP HW4 Improved water access for recreational users.

This plan supports new and improved access and infrastructure to the River Dart for recreational watercraft users. Improvements should be focussed at North Embankment in the vicinity of the Higher Ferry and include the following:

- a) An improved slipway on the North Embankment indicated in Map 19.
- b) The present boat storage facilities on Coronation Park should be retained and enhanced;
- c) Short term parking provision for craft and vehicles adjacent to the slipways indicated in Map 19.



Map 19 Proposed slipway and associated short term craft and vehicle parking in the vicinity of the Higher Ferry. -Source; SHDC, the Dartmouth Public Slipway Trust and AECOM consultants



6.6.14 Education

The Key education issue for the Plan is to ensure that adequate land is available for future education provision. allowance must be made for a potential significant increase in school-age population through housing development at Cotton through JLP Policy TTV4. There should also be safe access to education facilities. Proposed land use for educational facilities should also benefit the town, such as parking, transportation, recreation and community use of facilities out of hours and term time.

POLICY DNP HW5 Education Facilities

a) Further development required by The Dartmouth Academy for education and sports purposes during the period of the Plan will be supported where such proposals meet the other policy requirements of this Plan and the JLP and their function, character, setting, accessibility, appearance, general quality, and amenity value is protected.

b) The area illustrated in Map 20 encompassing the Dartmouth Academy and grounds is safeguarded for education and community related uses. A change of use will only be supported if the facilities are replaced by facilities of equal or higher quality, economic viability and value to the community or it can be demonstrated they are no longer needed.



Map 20 Dartmouth Academy, area safeguarded for education and community uses lined in red



7. A sustainable and deliverable plan

7.1 Sustainable Development

7.1.1 One of the fundamental factors underlying this Plan is that it contributes to making Dartmouth and the plan area more sustainable. This Plan respects the Government's approach to sustainable development as set out in the National Planning Policy Framework. A clear definition of sustainable development provided by Locality¹¹ is;

'Enabling growth to cater for the needs of current generations but ensuring that growth doesn't mean worse lives for future generations'

7.1.2 Some of the features of this Plan that make Dartmouth more sustainable are:

- A high level of community engagement;
- Mixed transport options encouraging use of public transport, walking and cycling;
- More local employment opportunities;
- Improved community facilities to promote health and wellbeing;
- Promotion of high quality design;
- New housing that responds to local needs and all ages;
- Protection and enhancement of the AONB, wildlife areas and measures to support biodiversity net gain;
- Conserving historic buildings and environments;
- Recognising the importance of landscape and open space, protection of historic landscape features.

7.2 Delivery

7.2.1 The Dartmouth Neighbourhood Plan Steering Group was set up by Dartmouth Town Council to develop, champion and engage the community on the Neighbourhood Plan. In due course the Steering Group will transfer the responsibilities for delivering the Plan back to the Town Council who will take on the responsibility of co-ordinating, stimulating and supporting policies and community aspirations identified in the Plan. It is recommended that the success of the plan is reviewed annually with a major review every 5 years carried out in consultation with the community and Local Planning Authority. This is to ensure the Plan is still current and remains a positive planning tool to deliver sustainable growth in Dartmouth.

7.2.2 Some projects will simply be brought forward by private individuals and independent organisations wishing to invest in site(s) and policies. However, many aspects of the Plan will be driven by public and community investment. Funding bids may have to be prepared and submitted and resources allocated.

7.2.3 For the Plan to be successful the Town Council will need to take a strategic role as owners of the Plan and keeping the 'whole picture' across the plan area in focus. Some aspects

¹¹ Locality Neighbourhood Plans Road Map Guide

All mapping in this document has been sourced from Parish Online. © Crown copyright and database right all rights reserved 100022628 2020© Contains Ordnance Survey data Crown Copyright and database right 2020



of the Plan will need to be explored in greater depth with a focussed group of participants that may have particular interests, covering each policy area;

- The natural environment
- Business, town centre regeneration and the economy
- Sustainable transport
- The town and built environment
- Affordable housing
- Health, wellbeing and leisure

7.2.4 The above groups should be provided with simple reporting and governance/terms of reference in order to ensure proper co-ordination. It is recommended that a member of the Town Council might chair each group. In order to be effective, these groups will have the liberty to co-opt individuals such as representatives of key external agencies. It is very important that such inclusion within the governance, decision-making or delivery structures of these initiatives does not mean that community representation is relegated to a minority stake.

7.2.5 To further the sustainability and carbon reduction policies and community aspirations of the Plan the establishment of a local social enterprise is supported. This could be similar to the <u>Plymouth Energy Community</u> whereby local people benefit from low cost renewable energy, investors get a fair return and a community benefit fund is generated to be able to support projects reducing fuel poverty and carbon emissions. (Appendix G, section 3).

7.2.6 Delivery groups for housing and business will be critical to the success of the plan. In parallel with the neighbourhood planning process the community in discussion with the Town Council may wish to consider the merit of a Community Land Trust (CLT) for the plan area as one of the delivery mechanisms for parts of the Plan. A CLT is a not for profit body that develops and stewards affordable housing, employment space, and other community assets on behalf of a community. The concept balances the needs of individuals to access land and maintain security of tenure with a community's need to maintain long term affordability, economic diversity and local access to essential services. CLTs are usually formed to deliver community-led housing, set up and run by members of a community to develop and manage these homes. However, they can also manage other assets important to the community, like employment spaces. There are now over 260 Community Land Trusts ¹²in England and Wales. The largest Community Land Trusts have over 1000 members each. Community Land Trusts have developed over 900 permanently affordable homes to date and are in the process of developing a further 16,000 homes.

¹² Community Land Trust Network <u>http://www.communitylandtrusts.org.uk</u>

All mapping in this document has been sourced from Parish Online. © Crown copyright and database right all rights reserved 100022628 2020© Contains Ordnance Survey data Crown Copyright and database right 2020



8. What happens next?

8.1 This version of document is now final; it has been prepared for the Referendum of the Dartmouth Neighbourhood Plan.

8.2 The plan and supporting evidence shall be published by SHDC on <u>https://www.neighbourhoodplanning.swdevon.gov.uk</u> and will also be available on the Dartmouth Neighbourhood Plan website page <u>https://dartmouthplan.org</u> and will be available for viewing at the Town Hall, Flavel Centre and Dartmouth Visitor Centre.

9. List of acronyms and glossary

AONB South Devon Area of Outstanding Natural Beauty

BRNC Britannia Royal Naval College **CAB** Citizens Advice Bureau **CLT** Community Land Trust **CWS** County Wildlife Sites **CPtED** Crime Prevention through Environmental Design **DCC** Devon County Council **DGP** Dartmouth Green Partnerships DHCMTS Devon Historic Coastal Market Town Survey **DNP** Dartmouth Neighbourhood Plan **DUC** Devon's Undeveloped Coast **DTC** Dartmouth Town Council **DVC** Dartmouth Visitor Centre **EA** the Environment Agency **GI** Green Infrastructure **HE** Highways England HotSW LEP Heart of the South West Local Economic Partnership HUCA Historic Urban Character Area H&WC Health and Wellbeing Centre **IMD** Indices of Multiple Deprivation JLP the Development Plan or Joint Local Plan for South Hams, Plymouth, and West Devon Councils (2014 to 2034) LAP Local Area for Play LEP Local Enterprise Partnership **LEAP** Local Equipped area for Play LGS Local Green Space MCTI Market and Coastal Town Initiative **NDP** Neighbourhood Development Plan **NE** Natural England **NEAP** Neighbourhood Equipped Area for Play **NPSG** the Neighbourhood Plan Steering Group for Dartmouth **NPPF** the National Planning Policy Framework **ONS** Office of National Statistics **OS** Ordnance Survey **OSSR** Open Spaces, Sports and Recreation Plan SAC Special Area of Conservation SEP Strategic Economic Plan SHDC South Hams District Council **SPD** Supplementary Planning Document SSSI Sites of Special Scientific Interest **TTV** Thriving Towns and Villages **TSDNHSFT** Torbay and South Devon NHS Foundation Trust **NP** Neighbourhood Plan **MW** Megawatt **UK** United Kingdom

SW South West



10. Appendices, tables and supporting evidence base

A1 Basic Conditions Statement	
A2 Consultation Statement	
A3 Habitat Regulations and Strategic Environmental	-
Assessment	Refer to
B1 to B5 Topic Group Papers	https://dartmouthplan.org/appendices/
C Dartmouth Town Council OSSR Plan	
C2 D and DSA submission re Norton Field	-
C3 Evidence from sports clubs	-
-	-
D Footpath Evaluation	4
E1 Green Matrix Sites	-
E2 Wildlife Resource Map and Report DBRC 2020	-
F Locally Important Views	-
G Climate Change Evidence	-
H Housing evidence and census data	-
H1 DCC Extra Care Housing Study Updated 2015	4
H2 Existing Second Homes data 2020	4
J Local and Non-Designated Heritage Assets	4
J1 Non-Designated Heritage Assets	4
J2 Designated Heritage Assets	4
J3 Devon Historic Coastal and Market Towns Survey	
and Historic Urban Character Areas for Dartmouth	
K1 Summary of 2016 Consultation Responses	
K2 Summary of 2021 Business Survey Responses	
L1 Dartmouth Conservation Area Appraisal	
L2 South Devon AONB Management Plan	
M1 Market and Coastal Town Final Report 2004	
M2 Retail and Leisure Study 2017 PBA	
N Housing Needs Assessment 2021 AECOM	
O Historic Flooding Incident Report	
P1 Development Brief Employment Sites (for	
information only)	
Q1 Transport Study 2004 by Parsons Brinckerhoff for	
DCC Issues Report	
Q2 Transport Study 2004 Proposals Report	
R1 Civic Spaces	
R2 Brownfield Sites Schedule (For Information only)	
R3 Brownfield Sites Map (for information only)	
S1 Dartmouth Hospital Register Plan	
S2 Support for Health and Wellbeing facilities in	
Lower Town	
T Evidence supporting the Settlement Boundary]
included in Policy DNP GE12	
· · · · · · · · · · · · · · · · · · ·	

All mapping in this document has been sourced from Parish Online. © Crown copyright and database right all rights reserved 100022628 2020© Contains Ordnance Survey data Crown Copyright and database right 2020

Green Space, environment, and community tables			
Table 1 Inventory of open spaces	Refer to		
Table 2 Local Green Space	https://dartmouthplan.org/tables/		
Nominations			
Table 3 Local Green Spaces Appraisals			
Table 4 Inventory of Community			
Facilities			
Table 5 Inventory of walks, cycle			
routes and Public Rights of Way			
Housing tables			
Table 1 Projected Household	Refer to		
Populations	https://dartmouthplan.org/tables/		
Table 2 South Hams affordability Ratio			
Table 3 Dartmouth Extra Care Housing			
Table 4 Devon Homes Choice			
Registered Households July 2020			
Table 5 Mix of affordable housing at			
Cotton Farm			
Table 6 Predicted Rate of Delivery of			
affordable and market housing at			
Cotton Farm			